Moisture Situation Update - April 26, 2017

Synopsis

Over the past week wet weather has continued to dominate over much of the province, with many areas experiencing a mix of rain and snow. During this time, south of the Peace River Region most agricultural lands have received at least 10-15 mm of moisture, with upwards of 20-40 mm recorded throughout much of the west-half of the Southern Region in and around the Medicine Hat area and all along the foothills and nearby plains, extending up as far north as Edson (see map 1). In contrast, the Peace Region was drier with most areas reporting less than 5 mm.

After a relatively dry winter, March 28th marked the beginning of a much wetter trend, particularly for areas lying north of Wetaskiwin, ranging up as far as the southern-half of the Peace River Region. Here, 28-day precipitation totals range from 50 mm to over 100 mm (see map 2). It is estimated that for some areas accumulations this great occur on average less than once in 50-years (see map 3). Much of this moisture fell as snow, with cooler than normal conditions prevailing, along with poor drying conditions.

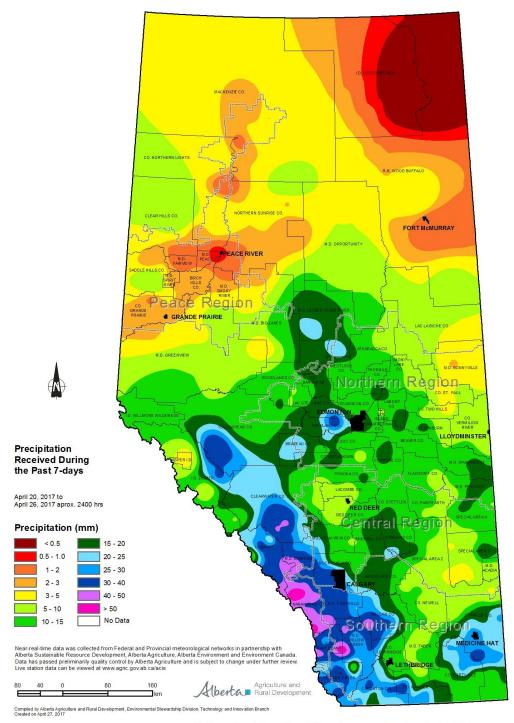
Across many parts of the province an unusually wet fall accompanied by this spring's above normal precipitation has resulted in soil moisture conditions that are well above normal for this time of year, with the exception on the northern tip of the Peace Region and a small area centered on the M.D of Taber, were conditions remain relatively dry (**see map 4**). Of significant note is that soil moisture reserves across a large area north of Wetaskiwin, stretching well up into the central Peace Region are estimated to be at least this wet, less than once in 50-years. Here, warm dry weather is needed in the coming weeks to allow seeding to progress in a timely fashion.

Additional maps can be found at www.agriculture.alberta.ca/maps
Near-real-time hourly station data can be viewed/downloaded at www.agriculture.alberta.ca/stations

Note: Data has about a two hour lag and is displayed in MST.

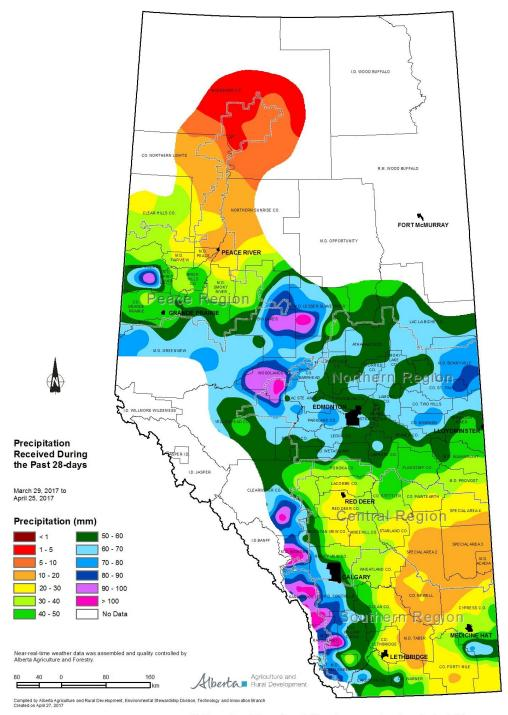
Ralph Wright Manager, Agro-meteorological Applications and Modelling Unit Alberta Agriculture and Forestry Phone: 780-446-6831

Map 1



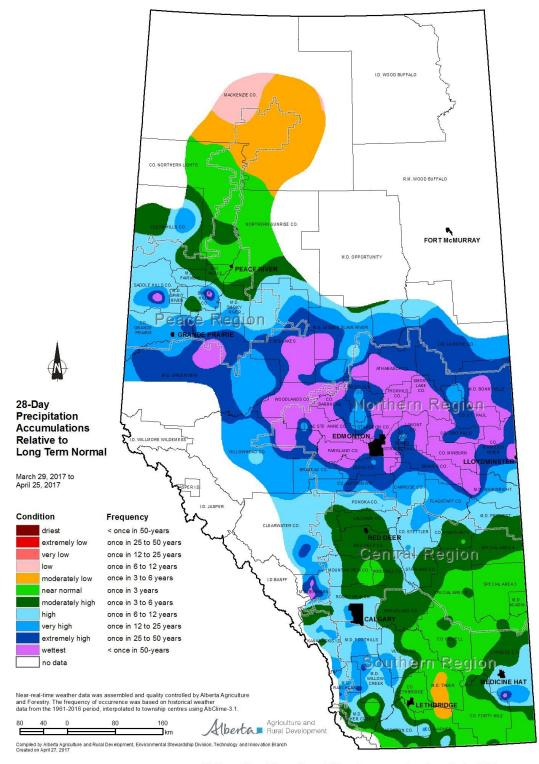
Visit weatherdata.ca for additional maps and meteorological data

Map 2



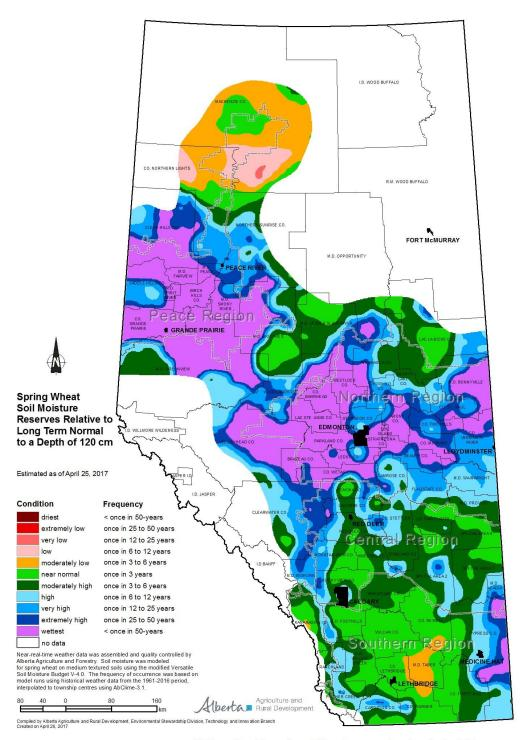
Visit weatherdata.ca for additional maps and meteorological data

Map 3



Visit weatherdata.ca for additional maps and meteorological data

Map 4



Visit weatherdata.ca for additional maps and meteorological data