
# BLUE RIDGE LUMBER INC.

# **OPERATING GROUND RULES**





### 2011

# BLUE RIDGE LUMBER INC. FMA

# **OPERATING GROUND RULES**

## BLUE RIDGE LUMBER INC.

# **ALBERTA**

SUSTAINABLE RESOURCE DEVELOPMENT

#### **ENDORSEMENTS**

The Blue Ridge Lumber Inc. FMA Operating Ground Rules, having been prepared in accordance with Section 11 (2) of FMA O.C. 505/95, and hereby endorsed this 11 day of February, 2011.

Blue Ridge Lumber Inc.	HER MAJESTY THE QUEEN in right of Alberta as represented by the Minister of Sustainable Resource Development		
Per:	Per:		
BRIAN R. DAVIES RPF 61 RONAL FORESTE	DARREN TAPP  RPF 492  NAL FORTEN  NAL FORTEN  TO NA		
Brian Davies (print name)	(print name)		
Woodlands Manager(title)	EXECUTIVE DIRECTOR FOREST MANAGEMENT (title) BRANCH		

# BRL FMA Operating Ground Rules Revisions From 2005 to 2011

(Effective Date: November 1, 2010)

# **2011 Revisions**

Ground Rule	ZUII KEVISIOIIS	
Number	2005 Version of the Ground Rule	2011 Version of the Ground Rule
General	Some edits were made outside of the joint review on May correction of spelling & grammar, changes to bolded text requirements of the OGR's, but rather to provide clarific table.	, etc., that did not change the intent, meaning or
3.3		Added to the Discussion: The company will follow Alberta's First Nations Consultation Guidelines on Land Management and Resource Development. Alberta will provide a list of relevant first nations to the company by Feb 1 of each year.
3.3.3 (h)	where a change to the approved GDP is proposed, an amendment is necessary.	where a significant change to the approved GDP is proposed, an amendment is necessary. Significant will be considered to be a change affecting another operator or an increase above the QAC.
3.3.3 (i)		h) as built plan (includes shape files of harvest boundaries and road location, watercourse crossings, road percentages, etc) from the previous year's harvest. (may be submitted under separate cover) at an agreed upon time or by March 1 <sup>st</sup> of the year following harvest. Where differences in harvest boundaries are less than that allowed in 3.5.5 the final boundary will come in through airphoto update. Where the difference is greater, the change shall be submitted with the AOP amendment.
3.4.5	Other forest operators affected by the FHP must agree, in writing, with the FHP before it will be approved. (see section 5.1.1	Other forest operators affected by the FHP must agree, in writing, with the FHP before it will be approved. Where agreement can't be reached see section 5.1.1
3.4.6 (b)	Laid-out harvest areas overlying the original SHS polygons and the proposed variance to the SHS,	Laid-out harvest areas overlying the original SHS polygons and the proposed variance to the SHS, and where possible harvest areas of other operators,
3.4.10	3.4.10 During implementation of the FHP all changes to an approved FHP must be validated by a RFP and reported (in a format acceptable to Alberta) to, and approved by Alberta prior to their implementation. Changes meeting the following criteria require only RFP validation and notification but don't require Alberta's approval:  a) Harvest area boundary changes where the final area by harvest area does not vary from the area in the FHP by more than five percent or changes more than 1 ha for blocks < 10 ha.	All amendments to harvest plans must be justified and submitted to Alberta in writing. RFP validation of all amendments is required. Any changes must be incorporated into the asbuilt plan.  3.5.5.1 Changes meeting the following criteria are considered 'Minor Amendments', and require only company RFP validation and notification to Alberta. Minor Amendments don't require Alberta's approval, provided all

- b) Road location changes by up to two ROW widths from location in FHP or as specified in the self reporting agreement.
- c) Changes shall not adversely affect buffers established for the protection of riparian areas, wildlife sites, historical resources, or aesthetic values.
- appropriate background checks (eg. LSAS) have been made and rationale for the change has been provided (changes can be implemented prior to notification but must be reported on the next monthly operations summary after implementation). Changes shall not adversely affect buffers established for the protection of riparian areas, wildlife sites, historical resources, or aesthetic values:
  - a) Additions to the approved AOP harvest area boundary where the final area does not vary from the area in the approved FHP by more than five percent for blocks greater than 10ha, or more than .5 ha for blocks less than or equal to 10 ha. Any additions to block areas must be approved by a Company supervisor prior to the change being carried out. Any resulting variances from the approved SHS must be categorized and reported as per 4.1.1. This ground rule does not apply to CTP's and DTP's and all additions to a harvest area must be within the company's disposition and landbase and be approved by Alberta.
  - b) Any deletions to block areas must be approved by a Company supervisor prior to the change being carried out and can not exceed the variance tolerance in 3.4.1. Any resulting variances from the approved SHS must be categorized and reported as per 4.1.1. This ground rule does not apply to CTP's and DTP's and all deletions to a harvest area must be approved by Alberta.
  - c) Exterior block roads moved to existing access or conventional seismic lines where regrowth is less than 3m and within 100 m of the approved AOP access. A company supervisor shall approve this move prior to the change being carried out.
  - d) Exterior block roads requiring the development of new Right-of-Way clearing (not detailed above) that are moved up to two Right-of-Way widths from the approved FHP road location. ROW is considered to be the maximum ROW allowed in Table 3 for the class of road proposed. A company supervisor shall approve this move prior to the change being carried out.
  - e) The interior block roads may be moved as required, provided that no additional watercourse crossings are required outside of that allowed in (f).
  - f) Crossings on ephemeral or intermittent watercourses may be added and reported on the first operations report after installation.
  - g) Change of a scheduled harvest area harvest season and its associated roads

		(including road standard changes) from Non- frozen to Frozen.  h) Any change to the approved AOP not listed in 3.4.9.1 shall be treated as an AOP amendment and requires the approval of Alberta prior to implementation. Alberta will provide the company feedback and/or approval of the AOP amendment within 10 working days of the submission.
3.4.6 (h)	All class 4 inter harvest area roads and proposed watercourse crossings shall be laid out and shown, (crossings on ephemeral watercourses don't need to be shown),	All class 4 inter harvest area roads and proposed associated watercourse crossings shall be laid out and shown, (crossings on ephemeral watercourses don't need to be shown),
3.4.11 and 3.4.12	Renumbered and left the same.	Now 3.4.10 + 3.4.11
3.5.4	a) Reference to the map(s) in 3.4.6 above	a) The map(s) referred to in 3.4.6 above including shape files of approved FHP harvest areas boundaries.
4.1	Replaced with new process	See Section 4.1
<b>4.2.1</b> Coniferous 15/11 and Salvage	Merchantable Tree: one that has a minimum diameter of 15 cm outside bark at stump height (30 cm) and a usable length of 4.88 m to a 10 cm diameter (inside bark).  Merchantable Piece: one that is 2.44 m (plus 5 cm trim allowance) or longer, with a 10 cm (inside bark) small end, where rot content or form does not render it unusable.	Merchantable Tree: one that has a minimum diameter of 15 cm outside bark at stump height (30 cm) and a usable length of 4.88 m to a 10 cm diameter (inside bark) where rot content or form does not render it unusable for the manufacture of lumber as defined by the Alberta Scaling Manual.  Merchantable Piece: one that is 2.44 m (plus 5 cm trim allowance) or longer, with a 10 cm (inside bark) small end, where rot content or form does not render it unusable for the manufacture of lumber as defined by the Alberta Scaling Manual.
4.2.2	Coniferous and deciduous log butts or large ends exhibiting advanced decay greater than 50% in area of the cut surface (basal area) may be bucked at 0.61 m intervals or less to 50% sound wood.	Coniferous and deciduous log butts or large ends exhibiting advanced decay greater than 75% in area of the cut surface (basal area) may be bucked at 1.2 m intervals or less until the decay begins to diminish. At that point the bucking shall revert to .61m until 50% sound wood.

4.2.3	Trees or butts (or large ends) of 19 cm diameter or less, containing soft rot, may be bucked at 0.61 m intervals to 100% clear face. For butts (large ends) greater than 19 cm in size, the normal bucking rules shall apply.	Coniferous trees or logs (large ends) of 19 cm diameter or less, containing soft rot, may be bucked at 0.61 m intervals to 100% clear face on both the butt and the top. For butts (large ends) greater than 19 cm in size, the normal bucking rules shall apply.
4.2.4	Maximum stump height when measured from ground level shall be no more than 30 cm or that used in the timber supply analysis for the FMP (e.g., 15 cm.). Exceptions may be approved in the FHP. (e.g. to delineate harvest areas, create rub posts for understorey protection)	Maximum stump height when measured from ground level shall be no more than 30 cm or that used in the timber supply analysis for the FMP (e.g., 15 cm.). Exceptions may be approved in the FHP. (e.g. to delineate harvest areas, create rub posts for understorey protection)
5.3.1	Moved into discussion and deleted first sentence. Renumbered section.	Upon request the local Fish and Wildlife office shall provide the relevant list of trappers to the forest operators before January 1 of each year.
5.4	Updated to new wording.	See Section 5.4.
5.6	Update to new wording	See Section 5.6
6.0 Table 2	Transitional streams: A buffer of treed vegetation will be left for 10m from the high water mark or to the top of the break in slope, which ever is further.	Transitional streams: Unless otherwise approved in the AOP a buffer of treed vegetation will be left for 10m from the high water mark or to the top of the break in slope, which ever is further.
7.1.1	Unless otherwise approved by Alberta, the size distribution of harvest areas within a compartment shall be representative of the natural variation of the landscape, which for the purpose of harvest planning, is the range of stand polygon sizes prior to harvest within the compartment boundary.	Deleted
7.3	Added Section 10.3 into 7.3 and changed wording of ground rule 10.3.1 into 7.3.4 as shown in the next column.	The FHP shall comply with direction provided in Community Firesmart Plans.
8.1.1 + 8.1.5	Deleted	Repeating of other standards. Removed to avoid issues when changes are made requiring multiple documents to be updated.
8.1.6	The 'Standards For Tree Improvement in Alberta' shall be adhered to in all silviculture planning and operations. The standards specify rules for seed and vegetative material collection, registration, storage, handling, and testing for improved stock.	The Alberta Forest Genetics Resource Management Standards (FGRM) shall be adhered to in all silviculture planning and operations. The standards specify rules for seed and vegetative material collection, registration, storage, handling, and testing for improved stock.

8.2.3 d	Deleted	Strata balancing directive covers this requirement off.
8.3.6	Added new ground rule to deal with planting boxes.	Planting boxes shall be disposed of within 24 months of logging (skid clearance) and are to be removed to an appropriate disposal facility if ground access exists or the block does not contain any debris piles. If ground access does not exist, boxes may be securely placed within existing debris piles for disposal by burning. All plastic shall be removed from boxes and disposed of at an approved waste disposal site prior to burning. Based on past operator performance to this issue, Alberta may condition the AOP to remove all boxes.
9.3	The total area covered by temporary roads, rutting, bared landing areas, displaced soil and unburnt debris piles created by timber harvesting operations shall not exceed five percent of each harvest area without prior approval of Alberta. Blocks less than 4 ha in size may have areas within the above categories up to seven percent with any exceptions to this requiring prior approval by Alberta.	Where an approved silvicultural strategy does not exist for reforestation of disturbed soil, the total area covered by temporary roads, bared landing areas, and displaced soil created by timber harvesting operations shall not exceed five percent of each harvest area without prior approval of Alberta. Disturbance is measured using length x average width.
9.6	Deleted: Not more than two percent of the harvest area shall be disturbed by ruts as measured by a linear transect system as defined in the Forest Soils Conservation Guidelines.	Operations shall cease within the sensitive site when instances of multiple ruts in a limited area are created that are clearly related to operations during unfavourable ground conditions.
10.1.2	30m non host buffer for Mistletoe.	20m non host buffer for Mistletoe.
10.3	Moved to 7.3	See 7.3
11.1.2	All roads, regardless of class, with a lifespan of greater than two years shall be built under the authority of a LOC.	All roads, regardless of class, with a lifespan of greater than five years shall be built under the authority of a LOC.
11.2		Modified section to remove ground rules related to LOC application.
11.3.4.7	Added Decompaction to a) and added f.	f) Where agreed to by Alberta, the company may leave ATV access for Silviculture purposes. Rollback shall be done on approaches to all watercourses.
11.4.1	The Water Act Code of Practice for Watercourse Crossings (Code of Practice) must be followed for all crossings considering the applicability table outlined below	Unless approved by Alberta the company shall only construct the crossings as described in Table 4.  See Table 4 Section 11.4
	Delow	See Table 4 Section 11.4

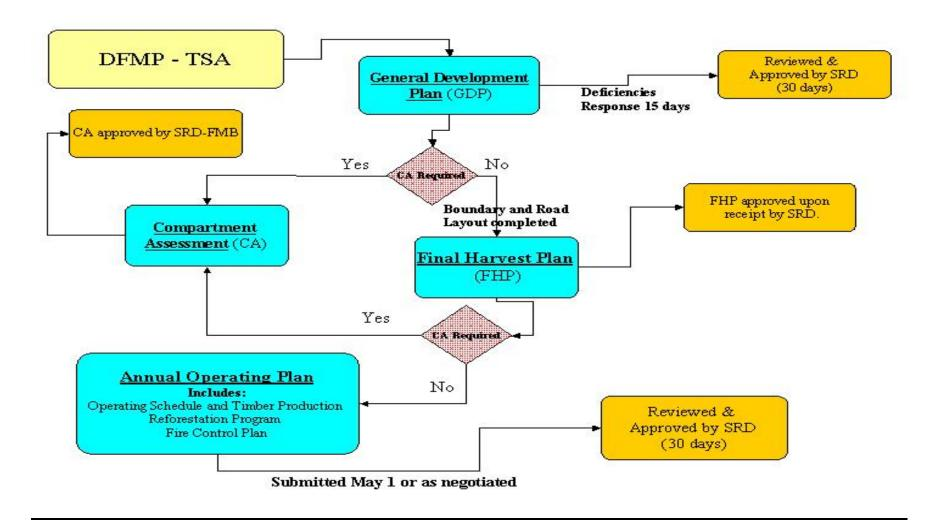
11.4.21 (b)	Logs delimbed and bucked at least 1.5 m longer than the grade fill at each end.	At least 1.5 m longer than the grade fill at each end and all limbs removed with removal of the crossing
A native timber bridge may be used on small permanent or intermittent streams or ephemeral draws, provided that all of these requirements are met.		A native timber bridge may be used on watercourses as per table 4 provided that all of these requirements are met:  g) The soil cap and separation layer is removed as soon as harvest, hauling and initial silviculture is complete;
11.4.24	Snow-fills may be used on watercourses during frozen conditions, provided that all of the following requirements are met:	Snow-fills may be used on watercourses as per table 4 during frozen conditions provided that all of the following requirements are met:
11.4.27	Watercourse crossings that are no longer required shall be reclaimed and their condition monitored annually until they are satisfactorily stabilized.	Watercourse crossings that are no longer required shall be reclaimed and inspected following reclamation to verify that the crossing has been satisfactorily stabilized and suitable measures to minimize the risk of erosion have been implemented. Suitable measures include:  A) Removing all watercourse crossing and drainage structures and reclaiming stream banks and approaches; b) Cross-ditching approaches, rolling back topsoil (including slash and logging debris) and within one year re-vegetating erodible bared surface areas with vegetation capable of maintaining bank stability, eg. this may include the use of sedges and willow cuttings
11.6	Moved several requirements from ground rules into the discussion	Camps and other facilities are often a necessary part of operations in remote areas. Forest operators require that such facilities operate in an efficient and cost-effective manner and are implemented without compromising the integrity of the environment.  Some of the best practices for camps and facilities include:  • Place sites out of visual and auditory range from mineral licks and key wildlife areas or use a default of one kilometer;  • Safe camp locations are a priority. Therefore, an evaluation of all potential risks shall be conducted prior to selecting a final camp location;  • Camps and fuel storage sites shall be identified in the annual fire control plan when proposed locations are known;

Appendix 2	2007 Directive	Updated to 2010 Directive
12.03	Companies harvesting more than 30,000 m³/yr shall have self-inspection agreements in place and shall carry out periodic inspections of active timber operations and report the information to Alberta in a format acceptable to Alberta. Reports based on the 2006-04 directive shall be submitted to Alberta once per month or at agreed to intervals. As built harvest area maps shall be submitted to Alberta by at an agreed upon time or by September 15 each year showing all harvest areas from the previous year's operations.	Reports based on the 2006-04 directive shall be submitted to Alberta once per month or at agreed to intervals. As built harvest area maps shall be submitted as per section 3.3.
		implemented.  Temporary fuel storage sites shall not be located within 100 m of any flowing watercourse.  Camp food and garbage storage shall minimize the potential for problems with wildlife. Recommend following the Bear Smart guidelines for specific mitigation relating to bears. Problems with wildlife shall be dealt with in consultation with Alberta.  GROUND RULES  11.6.1 Any facility or camp that shall be in place for more than twelve consecutive months requires an appropriate disposition under the Public Lands Act. Temporary field authorities (TFAs) are required for camps to be in place less than twelve consecutive months.  11.6.2 Any facility or camp must adhere to all provincial regulations related to the camp (ie. Public Health Act – Work Camp Regulation.).  11.6.3 Where feasible, forest operators shall establish temporary camps and/or other facilities within either new harvest areas or existing clearings (ie. Gravel and borrow pits).
		Camps shall be kept clean. Proper mechanisms for the disposal of hazardous and non-hazardous waste shall be

# TABLE OF CONTENTS

	FIGU	JRE 1 PLANNING FLOWCHART	1				
1.0	GRO	OUND RULE SCOPE	2				
	1.1	REGULAR REVIEWS	2				
2.0	THE	E TOPICS	2				
3.0	OPE	ERATIONAL PLANNING	3				
	3.1	PLANNING PROCESS	3				
	3.2	COMPARTMENT ASSESSMENT					
	3.3	GENERAL DEVELOPMENT PLAN.					
	3.4	FINAL HARVEST PLAN.					
	3.5	ANNUAL OPERATING PLAN.					
	3.6	SALVAGE PLANNING					
4.0	UTI	LIZATION	13				
	4.1	STAND UTILIZATION	12				
	4.1	TREE UTILIZATION					
	4.2	TREE UTILIZATION	14				
5.0	INT	INTEGRATION WITH OTHER USERS10					
	5.1	DECIDUOUS/CONIFEROUS INTEGRATION					
	5.2	FOREST RECREATION AND TOURISM	16				
	5.3	TRAPPING	17				
	5.4	RANGE MANAGEMENT					
	5.5	FOREST AESTHETICS					
	5.6	HISTORICAL RESOURCES	19				
6.0	WA	TERSHED PROTECTION	20				
	TAB	LE 1. WATERCOURSE CLASSIFICATION	22				
		LE 2. STANDARDS AND GUIDELINES FOR OPERATING BESIDE					
	WAI	TERCOURSES	24				
7.0	HAI	BITAT MANAGEMENT	27				
	7.1	LANDSCAPE PLANNING AND HARVEST AREA DESIGN	27				
	7.2	HARVEST AREA DESIGN AND LAYOUT					
	7.3	DEBRIS MANAGEMENT.					
	7.4	STRUCTURE RETENTION					
	7.5	UNDERSTOREY PROTECTION	34				
	7.6	FISHERIES AND THE AQUATIC ENVIRONMENT					
	7.7	SPECIES OF SPECIAL CONCERN					
8.0	SIL	VICULTURE	45				

	8.1	PLANNING	
	8.2 8.3	REFORESTATION PROGRAMSILVICULTURE OPERATIONS	
9.0		LS	
	FIGU	URE 2 SOIL COMPACTION AND RUTTING RISK DIAGRAM	51
10.0	FOR	REST HEALTH/PROTECTION	52
	10.1 10.2	INSECT AND DISEASEWEED MANAGEMENT	
11.0	ROA	ADS	53
	11.1	ROAD CLASSIFICATION	53
	TAB	LE 3. ROAD CLASSIFICATION AND DESIGN	55
	TAB	LE 3A – ROAD CLASSIFICATION FOR THE CARIBOU AREA	57
	11.2 11.3 11.4	ROAD PLANNING AND DESIGNROAD CONSTRUCTION, MAINTENANCE AND RECLAMATIONWATERCOURSE CROSSINGS	59
	TAB	LE 4 – ACCEPTABLE CROSSING STRUCTURES	63
	11.5 11.6	ACCESS CONTROLCAMPS AND FACILITIES	
12.0	REP	ORTING	69
		A 1 ROLE OF REGULATED FORESTRY PROFESSIONALS (RFP) IN IANAGEMENT.	70
APPI	ENDIX	X 2 DEBRIS DISPOSAL POLICY	72
APPI	ENDIX	3 DIRECTIVE FOR WEED MANAGEMENT	75
APPI	ENDIX	4 GLOSSARY	80
A DDI	ZAIDIX	Z EHD/A OD CHECKI ICTC	02



**Figure 1 Planning Flowchart** 

# Blue Ridge Lumber Inc. - FMA Operating Ground Rules

# 1.0 GROUND RULE SCOPE

The following ground rules apply to the FMA holder and all other timber disposition holders authorized under the Forests Act and Timber Management Regulation operating within the FMA area. Ground rules are the practices used in planning and conducting forest management operations which constitute the methods used to implement decisions made in the FMP and other higher level plans such as Integrated Resource Plans (IRP). In the event that these strategic plans do not exist, the ground rules shall establish practices that minimize the chance of negative impacts from forest management operations.

Authorizations by Alberta do not imply authorization under federal legislation and requirements, notably the federal Fisheries Act and Migratory Birds Convention Act. The proponent must seek advice and approvals of the federal agencies (Department of Fisheries and Oceans, Environment Canada) regarding federal legislation requirements.

#### 1.1 REGULAR REVIEWS

The intent is to have an annual review of ground rules if requested by either forest disposition holders or Alberta. This is not meant to be a complete redevelopment but rather an opportunity to fine-tune the ground rules. It is expected that regular reviews will allow participants to plan revisions more systematically and to correct any inconsistencies or problems. It will also create the ability to regularly consider modifications that reflect the best and most current knowledge and tools available. Changes made to the ground rules during the review will require the updated document to be signed by Alberta and the company.

# **2.0 THE TOPICS**

Each topic includes a purpose, discussion, and ground rule heading.

#### **PURPOSE**

A statement of what the topic is designed to accomplish.

#### DISCUSSION

Include background information, research knowledge, and reasons for the concern. The discussion shall focus on why a ground rule is needed. Alternative actions or solutions could also be discussed here.

#### **GROUND RULES**

These are definitive statements of the desired results to be achieved and a clear indication of what is expected. The ground rules shall be relevant, measurable, understandable and achievable. A summary of the ground rules constitutes a checklist necessary for RFP validation.

## 3.0 OPERATIONAL PLANNING

#### 3.1 PLANNING PROCESS

#### **PURPOSE**

The operational planning process is designed to expedite the implementation of the DFMP. Where management direction has not been established through an approved DFMP, then required decisions shall be made during this operational planning process.

#### DISCUSSION

The planning process includes five main components:

- 1. <u>Approved Detailed Forest Management Plan</u> (DFMP)
  Spatial Harvest Sequence (SHS) for first two 10-year periods
- 2. <u>Compartment Assessment</u> (CA) A CA shall be required when information or major issues are identified that in Alberta's opinion, have not been addressed in the DFMP. In the event that the SHS is deemed by Alberta to be inappropriate due to a significant change in circumstances since the approval of the FMP, a compartment assessment describing current issues shall be required. (see section 3.2)
- 3. General Development Plan (GDP) The GDP gives a comprehensive description of a forest operator's proposed harvest strategy, road building plans, and reclamation operations for a five-year period, and includes all licences and permits. The GDP is used to guide integration of activities. (See section 3.3)
- 4. <u>Final Harvest Plan</u> (FHP) The FHP is a map and associated report describing the laid out harvest plan. (See section 3.4)
- 5. <u>Annual Operating Plan</u> (AOP) The AOP describes operations in detail through a series of components that shall be submitted together at the same time, or as individual submissions on a schedule approved by Alberta:
  - a) Operating Schedule and Timber Production
  - b) Applicable Final Harvest Plans
  - c) General Development Plan
  - d) Compartment Assessments as required
  - e) Reforestation Program
  - f) Fire Control Plan
  - g) Road Plan

(See section 3.5)

#### 3.2 COMPARTMENT ASSESSMENT (CA)

#### **PURPOSE**

To address significant issues that has arisen since the approval of the FMP.

#### DISCUSSION

It is recognized that circumstances change over time and it is possible that the SHS approved in the FMP may prove to be inappropriate. Where Alberta deems it necessary, a CA shall be completed to adjust the operational plan for the area. CAs are necessary when major new issues or information that have been identified since FMP approval make the SHS inappropriate. (E.g., Forest fire, insect or disease, species of special management concern, a major change in land use direction or an unacceptable variance of >20% of the SHS/compartment/ decade as determined by the Area Manager and the manager of FMB) The CA shall describe how the new issues will be incorporated into the FHP. In completing the CA, operators must consult in a meaningful way with stakeholders and strive to reach general agreement on issues. The CA provides an opportunity to reconsider management strategies at the time of operational planning if warranted.

#### GROUND RULES

- 3.2.1 Alberta shall decide on the boundaries of the area on which a CA is required after consultation with the forest disposition holder.
- 3.2.2 If a CA is required, the operator must receive Alberta's approval for the CA prior to the submission of a FHP.
- 3.2.3 A CA is considered current if it has been approved by Alberta and the FHP is submitted to Alberta within three years of approval. The approval of the CA will include a timeline that the CA will remain valid.
- 3.2.4 The CA shall include any maps, analyses, and reports deemed necessary by Alberta to adequately address the issues. Ie. Watershed flow analysis.

#### 3.3 GENERAL DEVELOPMENT PLAN (GDP)

#### **PURPOSE**

To provide a projection of activities for the next five years to:

- a) Guide the integration of activities
- b) Schedule timber disposition administration activities;
- c) Predict cut control status;
- d) Co-ordinate the development and reclamation of roads.

#### DISCUSSION

The primary components of the GDP include a forecast of the areas scheduled for harvest for a five-year period and a summary of variance from the SHS for existing FHPs or long-term road plans outlined in the FMP. The GDP must also include the current status and forecast of the respective AACs and cut control period for each of the operators within the planning area. This could be either a joint submission by all operators or separate submissions containing consistent information between operators.

In addition to outlining the projected wood supply forecast, the GDP shall also include details regarding road requirements, and fish and wildlife issues within the planning area. The company will follow Alberta's First Nations Consultation Guidelines on Land Management and Resource Development. Alberta will provide a list of relevant first nations to the company by Feb 1 of each year. It is expected that there will be substantial discussion on significant issues with Alberta before the FHP is submitted. i.e. timing constraints

- 3.3.1 The GDP submission date is May 1 of each year unless otherwise approved by Alberta. Alberta shall respond within 15 days identifying any deficiencies in the GDP. The GDP shall be approved subject to an appraisal by Alberta. Approval will be within 30 days if the plan is complete and accurate. One hard copy and one digital copy shall be submitted per Area office.
- 3.3.2 Prior to approval other forest operators affected by the GDP must agree in writing to the upcoming year's production described in the GDP. Proposed over-cuts shall not be approved. (see section 5.1.1)
- 3.3.3 The GDP consists of the following:
  - 1. Schedules with the following information:
    - a) the volumes to be harvested each year by compartments by management unit by species group for the next five-year period;
    - b) quadrant/cut control period production summary table for all dispositions (by year); utilization standards in effect for each year. Includes volume retained for structure retention (as per section 7.4);
    - c) Class I, II and III road developments showing planning and consistency with the DFMP road corridor plan;
    - d) all roads noted that are to be monitored, and all outstanding and anticipated reclamation work related to LOC road and stream crossings; (see 11.2.1.1)
    - e) a brief description of potential issues arising from the proposed harvest activities that have been identified through discussions with Alberta or other known resource users;
    - f) companies may seek "approval to layout" for areas outside the SHS prior to submitting a FHP;
    - g) a description of variances from the SHS. Compartment specific year to date variances (as per 4.1.1);
    - h) where a significant change to the approved GDP is proposed, an amendment is necessary. Significant will be considered to be a change affecting another operator or an increase above the QAC.
    - i) as built plan (includes shape files of harvest boundaries and road location, watercourse crossings, road percentages, etc) from the previous year's harvest. (may be submitted under separate cover) at an agreed upon time or by March 1<sup>st</sup> of the year following harvest. Where differences in harvest boundaries are less than that allowed in 3.5.5 the final boundary will come in through airphoto update. Where the difference is greater, the change shall be submitted with the AOP amendment.
  - 2. A map (of appropriate scale) that shows the following:

- a) proposed haul routes for the upcoming year up to numbered highways (differentiating existing roads from roads to be constructed) and primary routes to be used for reforestation access;
- b) compartments and timber dispositions to be operated;
- c) other important forest resource areas or facilities ie. Trumpeter Swan lakes, provincial parks etc. that could be directly affected by harvesting

#### 3.4 FINAL HARVEST PLAN

#### PURPOSE: To describe the laid out harvest and road design

#### DISCUSSION

The primary components of a Final Harvest Plan (FHP) are a map and report that clearly show and document the harvest area boundaries, roads and water crossings for the harvesting area. The design shall be valid for five years from the time of approval, unless issues deemed significant by Alberta arise during this period.

#### GROUND RULES

- 3.4.1 A FHP shall be approved by acceptance if:
  - a) validated by a RFP;
  - b) variance less than 20% of the area sequenced in the SHS, by compartment per decade;
  - the harvest area (ha) does not exceed 100% of the total area in the SHS or strata description table by compartment per decade as tracked in the GDP;
  - d) it adheres to all ground rules as per the FHP checklist, see Appendix 5.

Any deviations from the ground rules shall be listed and justification provided for Alberta review. The review will be focused on the variances with approval required by the Area Manager.

Where the FHP does not meet standards a, b, or c, the FHP shall undergo a full review by Alberta. Variances from the SHS shall be reported annually in the FHP in a format acceptable to Alberta. (See section 4.1.1)

- 3.4.2 Companies have reported block and road specific ground rule deviations.
- 3.4.3 If a CA was completed, the FHP shall undergo a full Alberta referral and review to ensure the direction in the CA has been implemented.
- 3.4.4 All FHPs submitted by operators who harvest more than 30,000 m<sup>3</sup> each year from Crown land, must be validated by a RFP. Validation means that, the OGRs were followed, the SHS was followed or variances identified, and all affected operators have agreed to the design. (See section 5.1.1)
- 3.4.5 Other forest operators affected by the FHP must agree, in writing, with the FHP before it will be approved. Where agreement can't be reached see section 5.1.1.
- 3.4.6 Maps shall accurately show the following information:
  - a) The approved forest inventory at an appropriate scale,
  - b) Laid-out harvest areas overlying the original SHS polygons and the proposed variance to the SHS, and where possible harvest areas of other operators,
  - c) Compartment boundary including all SHS polygons,
  - d) All existing roads used to access forest operations,
  - e) All applicable laid out Class 1 3 roads and corresponding watercourse crossings and structures,

- f) All class 4 inter harvest area roads and proposed associated watercourse crossings shall be laid out and shown, (crossings on ephemeral watercourses don't need to be shown),
- g) Locations of access control measures where required (existing and proposed),
- h) Planned watercourse crossing locations on small or large permanent watercourses,
- i) Current dispositions and reserves, e.g., Registered Trapline boundaries, permanent sample plot locations, (see 3.4.6 (e)
- j) Watercourses, their classifications and protective buffers,
- k) Springs, water source and seepage areas,
- l) Current information on previously harvested areas, existing trails, seismic lines, power lines, pipelines, and
- m) Sensitive wildlife sites as per section 7.7.6.2
- 3.4.7 In addition to the FHP map, the following information is required:
  - a) Area (ha), and coniferous and deciduous volume for each proposed harvest area.
  - b) Summary table of variances from the SHS by compartment for each FHP submitted, (see section 4.1.1)
  - c) Reforestation strata designation for each harvest area,
  - d) Information required in 3.4.6 (i) may be shown in tabular format instead of on the map,
  - e) Description of how the CA is addressed in the FHP, if applicable,
  - f) List of watercourse crossing location and watercourse crossing structure types as per 3.4.6 (e, f, and h), structure type shall be reported on the next block status report after installation,
  - g) Access control methods employed, and
  - h) Description of integration with other forest operators (see section 5.1.1),
- 3.4.8 Road design and location shall be described for all roads not identified in the phased road planning process or the FMP's long-term road development plan. These road comments include the following:
  - a) Road class and season of use, and
  - b) Where existing roads haven't been incorporated into the design, companies shall provide justification for proposed roads.
- 3.4.9 Where applicable the following comments shall be described for each harvest area:
  - a) Harvest area comments shall be included on the harvest area map that depicts the laid-out harvest area boundary and roads. The information in 3.4.9.1 shall be depicted either on the harvest area map or in text. Another option would be to clearly show information described in 3.4.9.1 on the FHP map and to clearly document the remainder of the information.
  - b) A harvest area map must be submitted in the following circumstances:
    - Harvest areas where a watercourse was unmapped or not mapped correctly on the FHP map.
    - Important wildlife sites as defined in section 7.7.6.2 (this information shall be made available for resource planning purposes only through Fish and Wildlife).
    - Laid out structure retention patches.
  - 3.4.9.1 The following information shall be submitted as per 3.4.9.
    - a) Layout bordering restricted areas, e.g., permanent sample plots (PSPs), private land, etc.,

- b) Tactics to address forest health issues,
- c) If required, protection of roadside vegetation and how to be done,
- d) Adjacent to permanent roads, strategies to address sight distance concerns with an attempt to maintain sight distance of 400m or less,
- e) Need for a detailed harvest area plan (see section 3.4.11), and
- f) Planned harvest areas exceeding maximum block sizes as defined in section 7.2, or harvest areas exceeding 100ha in the SHS.
- 3.4.10 Detailed harvest area plans (DHAP) are required when there is higher than average potential for environmental damage if operations are not carefully planned. Circumstances that merit DHAPs are:
  - a) Areas of steep topography requiring specific road location and construction or specialized harvesting equipment on slopes >45%.
  - b) Unstable slopes are generally to be avoided but if this is not possible it is necessary to plan operations carefully to minimize impacts.
  - c) Harvest areas with numerous water source areas, seepages, or drainages.
  - d) Harvest areas requiring understory protection using planned protection techniques. (see section 7.5)
  - e) Harvest areas located near high-value recreation areas or identified as highly sensitive in the FMP e.g. Provincial Park, campground.
  - f) Partial harvests, excluding commercial thinning (CT) and pre-commercial thinning (PCT).
  - g) Layout bordering or encompassing riparian management zones when different than the standards in section 6.0.
- 3.4.11 The DHAP shall include a map of appropriate scale to the issue(s) and describe how the concern will be addressed in operations. DHAPs are submitted to Alberta but do not require approval.

#### 3.5 ANNUAL OPERATING PLAN

#### **PURPOSE**

To annually authorize all road, harvest and forest management activities for the operator.

#### DISCUSSION

The AOP articulates in detail the activities proposed for the current year and must be approved by Alberta before timber operations shall commence. The AOP components include:

- a) Operating Schedule and Timber Production
- b) Applicable Final Harvest Plans
- c) Compartment Assessments (if applicable)
- d) Reforestation Program
- e) Fire Control Plan
- f) Road Plan
- g) General Development Plan

Refer to Appendix 1 for RFP validation requirements

For timber permit operators and small quota holders who harvest less than 30,000 m<sup>3</sup> annually, Alberta has alternate AOP submission requirements.

- 3.5.1 The AOP submission date is May 1 of each year unless otherwise approved by Alberta. Alberta shall respond within 30 days. The AOP shall be reviewed by Alberta with approval subject to the outcome of the review.
- 3.5.2 The Operating Schedule and Timber Production, Reforestation Program, Fire Control Plan, and Road Plan, are submitted as in 3.5.1 above, unless otherwise agreed to by Alberta. The schedule for submitting any necessary CA, GDP and FHPs may be different.
- 3.5.3 Only harvest areas and roads with FHP approval shall be scheduled for operations in the AOP submission. The AOP is a schedule of harvest areas and roads approved for operations.
- 3.5.4 The Annual Operating Plan shall contain the following components:
  - a) The map(s) referred to in 3.4.6 above including shape files of approved FHP harvest areas boundaries.
  - b) Administrative and Timber Production Information:
    - I. Name of disposition holder(s)
    - II. Number of the disposition(s)
    - III. Date of submission and effective period
    - IV. Location of mill where timber will be manufactured or processed, or other reporting options.
    - V. Where all volumes (deciduous and coniferous) will be charged (Quota, deciduous timber allocation, Deciduous Timber Permit, FMA, Commercial Timber Permit) Community timber permit program (require direction on what to do with the unallocated AW, BW PB in W2?
    - VI. Proposed volume to be harvested by timber disposition.
    - VII. Community Timber Program Operators shall include all road use agreements

- VIII. Scaling methodology, e.g., weigh scale, other arrangements, (not necessary if otherwise submitted)
- IX. Utilization standards
- X. Declaration or list of key stakeholder notifications (See Sec 5.0)
- c) Operating Schedule a table which outlines:
  - I. List of harvest areas proposed for harvest (including area and volume by species or species group, with totals)
  - II. Lists of roads proposed for construction, maintenance and reclamation for non-LOC roads, except in-harvest area roads. It includes watercourse crossings to be built or installed or removed/maintained.
  - III. Declaration of outstanding operational items, or an agreement with Alberta on reporting of outstanding operational items
  - IV. Annual Reforestation Program (see section 8.2)
- d) Fire Control Plan which covers suppression equipment (see section 10.3 Fire Management, ground rule 10.3.3), and debris disposal,
- e) GDP and if applicable CA.
- 3.5.5 All amendments to harvest plans must be justified and submitted to Alberta in writing. RFP validation of all amendments is required. Any changes must be incorporated into the as-built plan.
  - 3.5.5.1 Changes meeting the following criteria are considered 'Minor Amendments', and require only company RFP validation and notification to Alberta. Minor Amendments don't require Alberta's approval, provided all appropriate background checks (eg. LSAS) have been made and rationale for the change has been provided (changes can be implemented prior to notification but must be reported on the next monthly operations summary after implementation). Changes shall not adversely affect buffers established for the protection of riparian areas, wildlife sites, historical resources, or aesthetic values:
  - a) Additions to the approved AOP harvest area boundary where the final area does not vary from the area in the approved FHP by more than five percent for blocks greater than 10ha, or more than .5 ha for blocks less than or equal to 10 ha. Any additions to block areas must be approved by a Company supervisor prior to the change being carried out. Any resulting variances from the approved SHS must be categorized and reported as per 4.1.1. This ground rule does not apply to CTP's and DTP's and all additions to a harvest area must be within the company's disposition and landbase and be approved by Alberta.
  - b) Any deletions to block areas must be approved by a Company supervisor prior to the change being carried out and can not exceed the variance tolerance in 3.4.1. Any resulting variances from the approved SHS must be categorized and reported as per 4.1.1. This ground rule does not apply to CTP's and DTP's and all deletions to a harvest area must be approved by Alberta.
  - c) Exterior block roads moved to existing access or conventional seismic lines where re-growth is less than 3m and within 100 m of the approved AOP access. A company supervisor shall approve this move prior to the change being carried out.
  - d) Exterior block roads requiring the development of new Right-of-Way clearing (not detailed above) that are moved up to two Right-of-Way widths from the approved FHP road location. ROW is considered to be the maximum ROW allowed in Table 3 for the class of road proposed. A

- company supervisor shall approve this move prior to the change being carried out.
- e) The interior block roads may be moved as required, provided that no additional watercourse crossings are required outside of that allowed in (f).
- f) Crossings on ephemeral or intermittent watercourses may be added and reported on the first operations report after installation.
- g) Change of a scheduled harvest area harvest season and its associated roads (including road standard changes) from Non-frozen to Frozen.
- h) Any change to the approved AOP not listed in 3.4.9.1 shall be treated as an AOP amendment and requires the approval of Alberta prior to implementation. Alberta will provide the company feedback and/or approval of the AOP amendment within 10 working days of the submission

#### 3.6 SALVAGE PLANNING

#### **PURPOSE**

Salvage planning shall be implemented when necessary to reduce the potential for loss of fibre.

#### DISCUSSION

Under certain circumstances, planning shall be expedited to reduce the loss of fibre from fire, disease or insect infestation, blowdown or other such unforeseen disturbances.

Salvage planning shall not be used when:

- a) The disturbance regime is slow moving and can be accommodated under conventional planning timeframes and protocols.
- b) The regime is not an imminent threat to green fibre.
- c) Fibre loss is deemed to be within an acceptable range.

Salvage planning does not confer rights to the planner to ignore other values, or the inherent value of a natural disturbance. It does allow for consideration of all values and for prompt, qualified, professional opinion to drive the process.

- 3.6.1 Salvage planning is initiated on the natural disturbance when deemed appropriate by Alberta through discussions with the company.
- 3.6.2 A FHP for the salvage area must be developed, and shall form part of the AOP.

  Modified timelines and content for the FHP shall be considered by Alberta.

  Detailed requirements may be published from time to time by Alberta. It is expected that there will be substantial discussion to resolve significant issues with Alberta before the FHP is submitted.

## 4.0 UTILIZATION

#### 4.1 STAND UTILIZATION

#### **PURPOSE**

To define merchantability specifications for stands and to determine which stands will be included in the planning process. The planned and harvested timber profile shall be the same.

#### DISCUSSION

The scheduling of stands is dependent upon the merchantability criteria outlined in the disposition holder's tenure document (i.e., FMA or Quota certificate.) and the assumptions used in the timber supply analysis for the area. Pertinent assumptions are comprised of deletions from the net landbase (e.g., subjective deletions, stream buffers, protected areas) and parameters that limit the availability of stands for harvest scheduling (e.g., earliest age of harvest, green-up limits). The SHS is the result of the interaction of these combined assumptions and defines the stands to be harvested by period required to produce the sustainable harvest level. The assumptions in the TSA are reflected in the SHS and although it would be ideal to follow the SHS exactly, common sense dictates that some variance is unavoidable. The intent of this topic is to provide guidance on how to address variance from the SHS. Prior to development of a FHP, all timber operators within the compartment shall meet with Alberta and agree to how variance will be tracked for the compartment, unless otherwise described in the DFMP.

#### **GROUND RULES**

#### 4.1.1 Variances from the SHS shall be categorized and reported as follows:

Variance from the SHS shall be tracked and reported by compartment. The total variance for all FHP's will be reported by compartment and updated if a new FHP is submitted for that compartment. Variances shall be identified as either permanent deletions from the net landbase, or deferrals to a later time, and, organized as follows:

- a) Deleted no longer contributing to the net landbase
- b) Deferred still contributing to the net landbase

# 4.1.2 Variances (areas and percentages) from the SHS shall be reported annually in a format acceptable to Alberta.

Operational variance – variance from the SHS determined by field and aerial reconnaissance and photo analysis of the SHS to develop a proposed layout map. The block has not been laid out at this point.

- a) Prior to submission of the FHP, discussions may take place regarding the operational variance for the compartment.
- b) Operationalize the SHS for the compartment and submit the operational variance along with the FHP. The compartment variance will include the total variance which includes the operational variance and the laid out variance.

Principles of tracking variance.

• All deletions or deferrals > or equal to .5 ha shall be reported.

- For blocks that are GPS'd, changes > or equal to 1ha shall be reported.
   A comparison of all slivers < 1ha will be provided comparing additions and subtractions and discussed at the first annual review.</li>
- All additions are tracked as part of the 100% of the SHS.

#### 4.2 TREE UTILIZATION

#### **PURPOSE**

To utilize all merchantable trees and pieces in a merchantable stand as defined by the timber disposition and the FMP.

#### DISCUSSION

Tree utilization assumptions in the FMP must be followed so that sustainability is not affected. The allowable harvest levels in the FMP are determined on standing timber volumes using the forest inventory and yield estimates. Cull and defect have been deducted from the total volume prior to the company determining its annual allowable cut (AAC). The average amount of cull and defect scaled out by the mills approved scaling practices is what is used for this deduction.

Since cull and defect are not part of the cut, they are not required to be utilized by the company even though the fibre may be suitable for use in products using woodchips or even burning to produce energy. The company's are responsible for utilizing the portion of the tree that has been used in determining their AAC. They may choose to utilize this additional fibre but are not required to do so by these ground rules.

#### **GROUND RULES**

4.2.1 The tree/piece utilization standards are stated in the applicable timber disposition and shall normally be one of the following standards.

# Coniferous Utilization Standards 15/10 Utilization

- Merchantable Tree: one that has a minimum diameter of 15 cm outside bark at stump height (30 cm) and a usable length of 4.88 m to a 10 cm diameter (inside bark) where rot content or form does not render it unusable for the manufacture of lumber as defined by the Alberta Scaling Manual.
- Merchantable Piece: one that is 2.44 m (plus 5 cm trim allowance) or longer, with a 10 cm (inside bark) small end, where rot content or form does not render it unusable for the manufacture of lumber as defined by the Alberta Scaling Manual.

#### 15/11 Utilization

- Merchantable Tree: one that has a minimum diameter of 15 cm outside bark at stump height (30 cm) and a usable length of 4.88 m to a 11 cm diameter (inside bark) where rot content or form does not render it unusable for the manufacture of lumber as defined by the Alberta Scaling Manual.
- Merchantable Piece: one that is 2.44 m (plus 5 cm trim allowance) or longer, with a 11 cm (inside bark) small end, where rot content or form does not render it unusable for the manufacture of lumber as defined by the Alberta Scaling Manual.

#### **Deciduous Utilization Standards**

#### 15/10 Utilization

- Merchantable Tree: one that has a minimum stump diameter of 15 cm outside bark and a merchantable length of 4.88 m or greater to a 10 cm top diameter (inside bark), or to the point where the stem is unusable or there is no central stem due to heavy branching.
- Merchantable Piece: one that is 2.44 m or longer to a 10 cm (inside bark) small end, where rot content or form does not render it unusable.

#### 13/7 Utilization

• Merchantable Tree: one that has a minimum diameter of 13 cm outside bark at stump height (30 cm) and a usable length of 4.88 m to a 7 cm top diameter (inside bark).

#### **Salvage Operations**

#### 19/13 Utilization

- This standard may be adopted by Alberta to encourage recovery of timber damaged by fire or insects and diseases in coniferous and deciduous stands.
- Merchantable Tree: one with a minimum diameter of 19 cm outside bark at stump height (30 cm) and a merchantable length of 5.0 m or greater to a 13 cm top diameter (inside bark) where rot content or form does not render it unusable for the manufacture of lumber as defined by the Alberta Scaling Manual.
- Merchantable Piece: one that is 2.44 m (plus 5 cm trim allowance) or longer, to a 13 cm (inside bark) small end, where rot content or form does not render it unusable for the manufacture of lumber as defined by the Alberta Scaling Manual.
- 4.2.2 Coniferous and deciduous log butts or large ends exhibiting advanced decay greater than 75% in area of the cut surface (basal area) may be bucked at 1.2 m intervals or less until the decay begins to diminish. At that point the bucking shall revert to .61m until 50% sound wood.
- **4.2.3** Coniferous trees or logs (large ends) of 19 cm diameter or less, containing soft rot, may be bucked at 0.61 m intervals to 100% clear face on both the butt and the top. For butts (large ends) greater than 19 cm in size, the normal bucking rules shall apply.
- 4.2.4 Maximum stump height when measured from ground level shall be no more than 30 cm or that used in the timber supply analysis for the FMP (e.g., 15 cm.). Exceptions may be approved in the FHP. (e.g. to delineate harvest areas, create rub posts for understory protection or to delineate small watercourses)
- 4.2.5 As per the Debris Management and Structure Retention ground rules, forest operators are permitted to leave merchantable volume in harvest areas if the approved FMP identifies specific stand structure retention strategies. In the absence of FMP guidance, the standards in section 7.4 apply.
- 4.2.6 All trees/pieces used in the construction of crossing structures may be scattered or piled along the right-of-way or in the harvest area, but they shall not be piled in riparian areas.

## 5.0 INTEGRATION WITH OTHER USERS

#### 5.1 DECIDUOUS/CONIFEROUS INTEGRATION

#### **PURPOSE**

To ensure that planning, harvesting and reforestation in overlapping dispositions are carried out efficiently and with a minimum of environmental impact.

#### **DISCUSSION**

Due to overlapping tenures, integration of activities between the various operators is essential. Alberta monitors the integration of roads and harvesting, but the responsibility for co-ordinating plans and operations lies with the operators.

Integration of activities is necessary to:

- a) Reduce the amount of time roads are open
- b) Reduce disturbance of wildlife
- c) Enable prompt reforestation

#### **GROUND RULES**

- 5.1.1 All operators with timber dispositions potentially affected by a FHP or GDP must agree to the FHP and GDP before approval is granted. If agreement cannot be reached after all meaningful consultation has taken place, the following dispute resolution process can be implemented. Areas of disagreement will be documented and forwarded to the SRD Senior Forester for review with the reviewing forester. Depending on the exact nature of the disagreement, SRD will either: 1) facilitate a dispute resolution process, or 2) direct the operators on areas of disagreement through conditions of approval.
- 5.1.2 All roading, harvesting and silviculture operations shall be completed at a time and in a manner that enables effective reforestation and minimizes road access.

#### 5.2 FOREST RECREATION AND TOURISM

#### **PURPOSE**

To manage the implications of forest management activities on forest recreation.

#### DISCUSSION

Forest management activities can impact recreational opportunities. Potential exists for increased public awareness and for increased recreational opportunities through co-ordination with forest management practices. The FMP may have addressed recreational issues through a variety of tactics.

#### GROUND RULES

5.2.1 Operational tactics to mitigate impacts on recreation and tourism shall be described in the GDP, FHP, or CA where required.

- 5.2.2 The forest operator shall work with stakeholders that have raised concerns with the operator or have been identified by Alberta.
- 5.2.3 Roads should be planned to avoid recreation sites. Roads shall be designed to minimize their impact on the recreation values of the area.
- 5.2.4 FHPs affected by recreational sites should provide opportunities for the enhancement of existing recreational trail and road systems whenever possible.

#### 5.3 TRAPPING

#### **PURPOSE**

To avoid damage to the infrastructure associated with Registered Fur Management Areas (RFMA) and to reduce the impact on trapping opportunities.

#### DISCUSSION

Communication with the owner and/or operator of a trapline is a key element in minimizing the impact of timber operations. Discussions held early in the planning process allow both the trapper and the forest operator to work co-operatively, with the least amount of disruption to their individual operations. **Upon request the local Fish and Wildlife office shall provide the relevant list of trappers to the forest operators.** 

#### **GROUND RULES**

- 5.3.1 A representative of the forest operator shall personally contact, or send a registered letter to the senior partners of a RFMA during the preparation of the FHP. Information provided by the trapper such as cabin locations, trails and other improvements, or concerns shall be noted at this stage. During the development of the FHP information and concerns shall be addressed. The forest operator shall provide the trapper with a copy of the approved FHP map.
- 5.3.2 At least ten days prior to commencing operations, the forest operator shall notify the trapper, preferably by personal contact, that timber operations are beginning in the RFMA.

#### 5.4 RANGE MANAGEMENT

#### **PURPOSE**

To integrate forest and range management operations.

#### **DISCUSSION** - update

The goal is to develop a co-operative, long-term relationship between grazing disposition holders and forest operators to sustain fibre and forage resources.

At the GDP, FHP and AOP stages of planning, the emphasis is to integrate harvesting, silviculture, and grazing schedules to ensure the sustainability of timber, forage, wildlife and watershed values (i.e., wildlife habitat, watershed protection). Specific harvesting and reforestation operations and grazing systems would be identified within components of the AOP.

Effective communication between the timber and grazing operators is necessary. Discussions held early in the planning process are intended to enable the grazing disposition holder and the forest operator to work co-operatively minimizing the disruption to their individual operations. Discussions from the beef/timber report are ongoing at the provincial level and results from the provincial beef/timber integration committee will be implemented upon their approval.

#### **GROUND RULES**

- **5.4.1** The forest operator shall follow the requirements of Directive 2006-01.
- 5.4.2 The forest operator shall consult with the grazing disposition holder within the FHP boundary, to address specific concerns during the development of the FHP. The FHP includes a description of strategies to communicate during and after timber operations.
- **5.4.3** The forest operator shall ensure that timber operations do not negatively impact the range management of the grazing disposition. Examples of these impacts include: damage or disruption to, range improvements (e.g. fencing, water developments), infrastructure, roads, and bridges. The forest operator is responsible to repair and/or replace any damage to these improvements and infrastructure.
- **5.4.4** The forest operator shall contact the grazing disposition holder in person or by phone a minimum of 10 days prior to commencing timber operations and after completion to discuss access and any other issues affecting the range management of the grazing disposition.

#### **5.5 FOREST AESTHETICS**

#### **PURPOSE**

To manage the visual impact of timber operations on the forest landscape.

#### **DISCUSSION**

The objective is to mitigate the impact of timber operations on the visual quality of the forest landscape by:

- Identifying the location of forest landscapes and other areas of high visual and scenic value, and setting objectives for their management;
- Addressing visual quality issues in the FMP.

#### Areas considered highly sensitive are those:

- a) Within, adjacent to or viewed from recreational sites and tourist developments;
- b) Seen from elevated viewpoints;
- c) Adjacent to or viewed from major travel corridors (roads, lakes and rivers); rural/urban forest interface and site-specific areas identified during the referral and public review process; or
- d) Adjacent to primary and secondary highways in Alberta.

Tactics to reduce the impacts of timber harvest and reforestation on visual quality may include: retention of forest structure and lesser vegetation at strategic vantage points in the harvest area, modification of harvest area design, low impact scarification techniques, vegetative buffers, and utilizing natural topography.

#### **GROUND RULE**

- 5.5.1 Highly sensitive areas shall be assessed and tactics shall be identified in the FHP to mitigate the impacts of harvesting and reforestation on visual quality.
- 5.5.2 Where the approved FMP identified highly sensitive areas and tactics, these areas will be identified in the FHP and a description of the mitigating tactics provided as per section 3.4.9.1.

#### 5.6 HISTORICAL RESOURCES

#### **PURPOSE**

To ensure that forest operators identify and protect historical and cultural resources.

#### DISCUSSION

There are many historical resources (as defined by the Historical Resources Act), located on Alberta's Crown land. In keeping with the requirements of Alberta Community Development, forest operators shall develop and implement a process for identifying and protecting resources that are regulated by the Historical Resources Act.

- 5.6.1 Historical resource records are confidential and shall not to be shared with the public.
- 5.6.2 If a previously unknown historical resource is discovered during road building, harvesting, or silviculture operations, the operations that may directly affect the historical resource shall cease and Alberta Culture and Community Spirit shall be notified.

## 6.0 WATERSHED PROTECTION

#### **PURPOSE**

To manage the implications of timber operations on water quality, quantity, and flow regime by:

- minimizing the potential for sedimentation in watercourses,
- preventing soil, logging debris and deleterious substances from entering watercourses,
- maintaining aquatic and terrestrial habitat, and
- complying with the Water Act.

#### **DISCUSSION**

The FMP shall address watershed water quantity and flow issues. Ground rules define operating practices to protect water quality and riparian values.

Riparian areas adjacent to watercourses and water source areas perform a number of ecological functions. Riparian areas help to regulate stream flows (storage and release of surface and groundwater), reduce sheet, rill and gully erosion, and moderate stream temperature. Functional riparian areas provide bank stability, debris for creating aquatic habitats and provide a source of food and nutrients for aquatic organisms. Riparian areas also provide habitats supporting a high diversity of wildlife species and other terrestrial biota, and provide corridors that can link different landscape and habitat features.

Authorizations by Alberta do not imply authorization under federal legislation and requirements, notably the federal Fisheries Act. The proponent must seek advice and approvals of the federal agencies (Department of Fisheries and Oceans) regarding federal legislation requirements.

- 6.1 Watercourses shall be classified according to Table 1, Watercourse Classification. In the event the channel classification is not distinctly evident, the width shall be determined by the average of measurements taken at 50-meter intervals over the length of the watercourse bordering the block. Where the distance bordering the block is not enough for two measurements reduce the measurement interval distance to 25m. Company standard operating procedures acceptable to the Area Manager may also be used to measure the watercourse to determine the appropriate classification from Table 1. Where uncertainty exists on the classification of the watercourse, the protection area shall default to the larger protection area.
- 6.2 Where greater than 50% of the forested area of a watershed is less than 30 years old for conifer predominant watershed or 15 years old for deciduous predominant watersheds, conduct the analysis in 6.3.
- 6.3 Predicted average annual water yield increase shall not exceed 15% in third-order streams unless otherwise approved in a FMP or by the Area Manager.
- 6.4 Measures shall be implemented, including temporary and permanent erosion control measures, to minimize erosion and prevent sedimentation from entering a watercourse or waterbody as a result of the company's operations.

- 6.5 Riparian protection areas shall be established as in Table 2, Standards and Guidelines for Operating beside Watercourses. Where uncertainty exists on the classification of the watercourse, the watercourse protection area shall be that required by the higher class of watercourse.
- 6.6 All watercourses shall be given the appropriate protection as described in Table 2.
- 6.7 Unless otherwise approved in FMP variances from the standards in Table 2, must demonstrate that aquatic and terrestrial objectives are met. Any such proposals shall undergo a full review by Alberta prior to being considered for approval.
- 6.8 Sediment, logging debris or deleterious materials (e.g., fuels, oils, greases, industrial or household chemicals or refuse) shall not be deposited into the water or onto the ice of any watercourse or water body during road construction, maintenance, harvesting, reclamation or silviculture operations.
- 6.9 Only crossings meeting the requirements of section 11.4 shall be used by equipment to cross watercourses.
- 6.10 Logs shall not be decked in watercourses, riparian areas, or seepage areas.
- 6.11 Authorized in-stream activities in fish-bearing watercourses shall be scheduled to avoid disturbing migration, spawning and incubation of fish species, and carried out in such a manner as to avoid stream sedimentation.
- 6.12 Beaver ponds shall have the same classification as the watercourse flowing out of the pond as measured at the smallest width within 50m of the dam.
- 6.13 Harvesting is not permitted within water source areas during non-frozen periods.

**Table 1. Watercourse Classification** 

Watercourse Classification							
Туре	Mapping Designation	Physical Description	Portion of Year Water Flows	<b>Channel Development</b>	Fisheries/Wildlife Values	Potential Impacts	
Class "A" Waterbodies	Solid Red Line on Watercourse Crossing Codes of Practice (Water Act)	Not applicable	Not applicable	Not applicable	Known habitats critical to the continued viability of locally or regionally important fish species; Habitat areas are sensitive enough to be damaged by any type of in-stream activity or changes to water quality or flow regime	Fish and fish habitat affected by sediment load, turbidity, disposition of sediment, chemical contamination or alteration of stream flow	
Class "B" Waterbodies	Solid (Variable Colour) lines overlain by small circles on Watercourse Crossing Codes of Practice (Water Act)	Not applicable	Not applicable	Not applicable	Key broadly distributed habitat areas important to the continued viability of a population of locally or regionally important fish species; Habitat areas are sensitive enough to be potentially damaged by in-stream activities; Potential short and long-term effects of in-stream activities considered to have detrimental effects on, and are high risk to, the survival of fish populations	Fish and fish habitat affected by sediment load, turbidity, disposition of sediment, chemical contamination or alteration of stream flow	
Large Permanent	Solid heavy line or double line	Major streams or rivers; Well-defined flood plains; Often wide valley bottoms	All year	Non-vegetated channel width exceeds 5m	Resident and migratory fish populations; Important over wintering, feeding and rearing habitat; Important wildlife feeding/travel corridors	Water quality often reflects all upstream land use impacts and natural processes; Primarily sedimentation of stream channels; Loss of wildlife habitat, restriction of movement	
Small Permanent			All year but may freeze completely in the winter or dry up during periods of drought.	Banks and channel well- defined Channel width from greater than 0.7m to 5m	Significant insect populations; Important spawning and rearing habitat; Resident and migratory fish populations; Over wintering for non-migratory species; Important wildlife feeding/travel corridors;	Primarily sedimentation of stream channels; Water quality and water yield; Fish population sensitive to siltation; Loss of stream bank fish habitat; Loss of wildlife habitat, restriction of movement	
Transitional	Usually solid although are sometimes broken heavy lines	Permanent streams; Often small valley bottoms; Bench floodplain) development	Some are 'transitional' to intermittent and dry up during drought	Transitional streams channel widths are between .4 and 0.7 meters	Significant insect populations; Important spawning and rearing habitat; Resident and migratory fish populations; Over wintering for non-migratory species; Important wildlife feeding/travel corridors;	Primarily sedimentation of stream channels; Water quality and water yield; Fish population sensitive to siltation; Loss of stream bank fish habitat; Loss of wildlife habitat, restriction of movement.	

## Continued....

**Table 1. Watercourse Classification** 

Watercourse Classification							
Туре	Mapping Designation	Physical Description	Portion of Year Water Flows	Channel Development	Fisheries/Wildlife Values	Potential Impacts	
Intermittent	Usually broken line;  To be identified during layout.	Small stream channels; Small springs are main source outside periods of spring runoff and heavy rainfall	During the wet season or storms Dries up during drought	Distinct channel development; Channel usually has no terrestrial vegetation; Channel width less than 0.4m; Usually some bank development	Food production areas; Potential spawning for spring spawning species; Drift invertebrate populations in pools and riffles; Spring fed areas may provide spawning potential for fall spawning species	Sedimentation from bank and streambed damage will damage fish spawning and invertebrate habitat as well as downstream fish habitat; Water quality and water yield	
Ephemeral	Not normally mapped	Often a vegetated draw	Flows only during or immediately after rainfall or snowmelt	Little or no channel development; Flow area is usually vegetated	Siltation may impact fish habitat downstream	Sedimentation downstream due to ground disturbance	
Water- Source Areas	To be identified during layout	Areas with saturated soils, surface flow or seepages	All year May or may not freeze in winter	No channel development, but may be pronounced vegetation changes	Year-round springs provide potential value to fall spawning fish; Potential high-use areas terrestrial wildlife	Disturbance may cause downstream sedimentation; Interruption of winter flow may disrupt fish egg incubation; Loss of mineral licks	
Lakes	Solid outline a water body Reserved areas noted on referral map	Large water collection areas permanently filled with water	Normally frozen in winter	Shorelines defined by absence of permanent terrestrial vegetation	Important fish-bearing habitat; Important bird nesting/rearing areas	Aesthetic values may be disrupted; Potential for wildlife disturbance; Local sedimentation	
Oxbow Lakes	Solid Heavy or Outline	Large water collection area formed when oxbow cut off from main river channel Often vegetated	Normally frozen in winter	N/A	Important habitat for ungulates	Thermal cover/grazing areas	

**Table 2. Standards and Guidelines for Operating Beside Watercourses** 

Watercourse	Roads, Landings, Decking and	Watercourse Protection Areas	Operating Conditions Within Riparian Areas and Water Source Areas Where Operations are Approved		
Classification	Bared Areas	Watercourse Protection Preus	Tree Felling	Equipment Operation	
Class "A" Waterbodies	Not permitted within 100m of high water mark. Any existing roads may be maintained at present classification standards. Any proposed watercourse crossings within 2 km upstream must be specifically approved in the AOP.	No disturbance or removal of timber within 100m of the high water mark; No duff disturbance of intermittent (min 10m vegetated buffer) or ephemeral drainages (minimum 5m vegetated buffer) within 2 km upstream of Class A waterbody.	Not permitted without specific Alberta approval	Not allowed without specific Alberta approval.	
Class "B" Waterbodies	Not permitted within 60m of high water mark. Any existing roads may be maintained at present classification standards. Any watercourse crossings within 500m upstream must be specifically approved in the AOP.	No disturbance or removal of timber within the appropriate riparian area specified by stream type unless specifically approved in the AOP; No duff disturbance of intermittent (minimum 10m vegetated buffer) or ephemeral drainages (minimum 5m vegetated buffer) within 500m upstream of Class B waterbody.	Trees shall be felled so that they do not enter watercourse. Should slash or debris enter the watercourse immediate removal is required without a machine entering the watercourse.	Where removal of timber within 60m is approved, no machinery is permitted within 30m of the high water mark.	
Large Permanent	Not permitted within 100m of the high water mark or water source areas within the riparian management zone unless specifically approved in the AOP.	No disturbance or removal of timber within 60m of high water mark unless specifically approved in the AOP. No removal of timber shall be approved within 10 m of the high water mark.	Trees shall be felled so that they do not enter watercourse. Should slash or debris enter the watercourse immediate removal is required without a machine entering the watercourse.	Where removal of timber within 60m is approved, no machinery is permitted within 20m of the high water mark;	
Small Permanent  Not permitted within 30m of the high water mark or water source areas within the riparian management zone unless specifically approved in the AOP.		No disturbance or removal of timber within 30m of high water mark unless specifically approved in the AOP. No removal of timber shall be approved within 10 m of the high water mark.	Trees shall be felled so that they do not enter watercourse. Should slash or debris enter the watercourse immediate removal is required without a machine entering the watercourse.	Where removal of timber within 30m is approved, no machinery is permitted within 20m of the high water mark;	
Transitional Watercourse	Not permitted within 30m of the high water mark or water source areas within the riparian management zone unless specifically approved in the AOP.	Transitional streams: Unless otherwise approved in the AOP a buffer of treed vegetation will be left for 10m from the high water mark or to the top of the break in slope, which ever is further.	Trees shall be felled so that they do not enter watercourse. Should slash or debris enter the watercourse immediate removal is required without a machine entering the watercourse.	Where removal of timber within 30m is approved, no machinery is permitted within 10m of the high water mark;	

Continued...

**Table 2. Standards and Guidelines for Operating Beside Watercourses** 

Watercourse Classification	Roads, Landings, Decking and Bared Areas	Watercourse Protection Areas	Operating Conditions Within Riparian Areas and Water Source Areas Where Operations are Approved	
			Tree Felling	<b>Equipment Operation</b>
Intermittent	Not permitted within 30 m of the high water mark or water source areas within the riparian management zone unless specifically approved in the AOP.	Buffer of brush and lesser vegetation to be left undisturbed along the channel; Width of buffer shall vary according to soils, topographical breaks, water source areas and fisheries values.	Trees shall be felled so they do not enter watercourses, unless otherwise approved by Alberta. Should slash or debris enter the watercourse, immediate removal is required without the machine entering the watercourse.	Heavy equipment may operate within 20 m only during frozen or dry periods. No skidding through watercourse except on snow/ice bridge or logfill. Crossings must be planned with adequate crossings to be removed on completion of operations.  Where fish and spawning movements have been identified, special crossings that do not obstruct upstream fish passage or cause stream siltation may be required.
Ephemeral	Construction not permitted within a watercourse or water source area, or within 2 km upstream of Class A and 500 m of Class B waterbody.[p	Buffer of undisturbed vegetation in wet gullies, Class "A" and "B" waterbody tributaries to be left undisturbed.	Accumulations of slash and debris to be removed progressively.	Skidding restrictions apply on Class "A" and "B" waterbody tributaries; Random skidding through watercourse only allowed during dry or frozen conditions.  Temporary crossings to be removed on completion of operations; On Class "A" and "B" waterbody tributaries, special crossing structures that do not cause stream siltation may be required.
Lakes (little or no recreation, waterfowl or sportfish potential	Not permitted within 100m of high water mark unless specifically approved in the AOP.	On lakes exceeding 4 ha in area, no disturbance of timber within 100 m of high water mark except where specifically approved in FHP. Where approval is granted to remove timber within the 100m zone, no timber shall be removed within 30m of the high water mark.	Trees shall be felled so they do not enter watercourses, unless otherwise approved by Alberta. Should slash or debris enter the watercourse, immediate removal is required without the machine entering the watercourse.	If timber removal is approved, no machinery to operate within 40 m of the high water mark.

**Table 2. Standards and Guidelines for Operating Beside Watercourses** 

Watercourse Classification	Roads, Landings, Decking and Bared Areas	Watercourse Protection Areas	Operating Conditions Within Riparian Areas and Water Source Areas Where Operations are Approved		
	Dareu Areas		Tree Felling	Equipment Operation	
Lakes (with recreational, waterfowl or sport fish potential)	For shorelines not located within reserved areas, no disturbances shall be permitted within 200 m of the high water mark unless specifically approved in the AOP.	On lakes exceeding 4 ha in area, no disturbance or removal of timber within 100 m of the high-water mark. Alberta in the FHP may require additional protection. On lakes less than 4 ha, removal of timber prohibited within 30 m of the high-water mark and any removal within 100 m requires Alberta's approval.	Trees shall be felled so they do not enter the waterbody, unless otherwise approved; Should slash or debris enter the watercourse, immediate removal is required without the machine entering the watercourse.	Consideration must be given to aesthetics when harvesting adjacent to lakes with recreational potential.	
Water source Areas and Areas Subject to Normal Seasonal Flooding	Construction not permitted unless approved in the AOP; No log decks permitted; The number of stream crossings must be minimized; No disturbance of organic duff layers or removal of lesser vegetation.	Treed riparian management zone of at least 20 m on all water source areas; No harvest of merchantable trees or disturbances of lesser vegetation unless specifically approved in the AOP; Buffer width may be altered according to its potential to produce surface water, provided it is approved in the AOP.	Heavy machinery not permitted with in water source areas during unfrozen soil conditions; Minimal disturbance or removal of duff or lesser vegetation; Timber may be harvested if stream sedimentation is the only resource concern, provided there is no disturbance of the organic soils and lesser vegetation when harvesting the trees; On unstable areas subject to blowdown, merchantable trees shall be carefully harvested from water source areas to minimize root disturbances of duff layers and watercourse damming.	Road construction, timber harvest, reforestation and reclamation shall be done with equipment capable of operating without causing excessive disturbance to the soil layers; Heavy equipment is not permitted during moist or wet soil conditions, but bay be operated during frozen periods; No soil caps or depositing of soil permitted on roads in water source areas, unless a separation layer is incorporated or the road is designed to provide adequate surface and sub-surface drainage away from the road bed; Where a separation layer is used, the soil cap shall e removed as operations are completed.	
Oxbow Lake	Construction not permitted within 100m of oxbow lake unless specifically approved in the FHP.	Operational buffer of brush and lesser vegetation to be left undisturbed along the channel.	Heavy equipment not permitted around oxbow lakes during unfrozen conditions. Trees shall be felled so they do not enter the waterbody, unless otherwise approved; Should slash or debris enter the watercourse, immediate removal is required without the machine entering the watercourse.	Approved activities shall be done with equipment capable of operating without causing excessive disturbance.	

See Water Act for definitions of class A and B waterbodies.

# 7.0 HABITAT MANAGEMENT

# 7.1 LANDSCAPE PLANNING

### **PURPOSE**

To implement timber operations in a manner that ensures landscapes maintain biodiversity and ecosystem function.

### DISCUSSION

Forest operators are expected to manage the forest cover in a manner that maintains biodiversity and ecological integrity. The SHS approved in the FMP is the mechanism by which the forest cover is managed.

Within landscapes managed for timber production, landscape patterns, cover types and seral stages can be managed to produce a desired future forest. The coarse filter approach to maintaining biodiversity in managed landscapes involves managing for suitable amounts and patterns of all forest cover types and all seral stages, along with managing for inherent natural spatial and temporal variability.

The variability of natural disturbances shall be considered when planning harvest area size and shape. This variability will help to provide habitat for species that are dependent on natural disturbance regimes. The use of Alberta Vegetation (AVI) polygon boundaries will help to plan this variability. Use of natural features as harvest area boundaries is consistent with natural disturbance and shall be used whenever possible.

Landscape planning requires that targets be set that are measurable. Targets describe the amount of each landscape element that will be created, maintained, or managed, as well as the spatial and temporal variability (expressed as a range) of each. Creating variability in natural landscapes is important because element amounts vary between landscapes, and the requirements of biota also vary. Targets will be refined over time using analysis based on natural disturbances, natural succession processes, current and historical conditions within the region, sub-region and ecodistrict or ecoregion.

Wildlife species of special management concern are major considerations in the selection of the SHS in the FMP.

Wildlife movement corridors are required to ensure that animals with large home ranges find passage between and within managed landscapes. When planning for wildlife habitat and movement corridors, the following factors shall be considered: watercourse classification/profile/pattern and associated valley definition, timber types and proximity to watercourses, travel corridor width, harvesting method, harvest area shape, continuity of forest cover or adjacency/size of forest patches.

Blue Ridge Lumber Inc. has an approved SHS as of September 1, 2004. If not otherwise addressed in an approved FMP, SHS or structure retention strategy, the following ground rules shall apply:

### **GROUND RULES**

**7.1.1** Adjacent watersheds of small permanent watercourses shall have wildlife corridors connecting their uplands.

# 7.2 HARVEST AREA DESIGN AND LAYOUT

# **PURPOSE**

### To provide direction for designing harvest as follows:

#### DISCUSSION

Detailed planning of harvest areas must address reforestation, wildlife habitat (e.g., line of site, hiding cover, sensitive sites), watercourse protection, integration with other land uses, understory protection, structure retention, road development and reclamation, and visual quality.

The following items affect harvest area size and shape:

- Current inventory polygon boundaries
- Tree species, age and silvicultural characteristics
- Habitat requirements of species of management concern and species at risk
- Key wildlife zones
- Amount and distribution of non-productive lands and immature treed lands
- Location and size of watercourses and buffers
- Location of roads, pipelines and power lines
- Topographic features
- Presence of viable understory
- Retention of shrub and tree patches
- Accessibility to all or part of the compartment
- Potential blowdown of peripheral and within-harvest area trees
- Insects and diseases
- Visual sensitivity

In the absence of a SHS, a preliminary harvest plan will be required in addition to the final harvest plan.

### PRELIMINARY HARVEST PLAN

The primary components of the Preliminary Harvest Plan (PHP) includes a verification of timber merchantability, accessibility, and condition and outlines a preliminary harvest design showing all existing and proposed harvesting activity within a defined area.

The defined area, which should be consistent with the approved General Development Plan (GDP), should also identify and classify all watercourses, critical wildlife habitat, as well as existing trails, seismic, power lines, and access within the planning area.

During the development of the PHP, efforts shall be made by the operator to notify all overlapping disposition holders and stakeholders that may be affected by the proposed development.

### **GROUND RULES**

- 7.2.1 In the absence of a SHS the following ground rules apply:
  A preliminary harvest plan, PHP, shall be developed and submitted for approval by
  Alberta which incorporates a two-pass harvest system, or multiple entry system
  where agreed to.
  - 7.2.1.1 A PHP shall be completed and approved by Alberta in the absence of a SHS.

- 7.2.1.2 The preliminary harvest plan will verify merchantable and unmerchantable timber types.
- 7.2.1.3 Harvest area design and layout as in section 7.2.
- 7.2.1.4 Maps shall accurately show the following information:
  - a) The approved forest inventory;
  - b) Area (ha) and coniferous and deciduous volume for each proposed harvest and reserve area;
  - c) All proposed roads within the harvest area boundaries;
  - d) Current dispositions and reserves, e.g. Registered Trapline Boundaries, permanent sample plot locations;
  - e) Watercourses, their classifications and protective buffers;
  - f) The location of all known springs, water source, and seepage areas;
  - g) Road corridors and LOC numbers and classes for both existing and proposed roads;
  - h) Planned water course crossing locations;
  - i) Current information on previous harvest areas, existing trails, seismic lines, power lines, pipelines and access routes;
  - j) Sensitive wildlife areas as per section 7.7.5.2;
  - k) Mark known important wildlife sites, e.g. mineral licks, nesting sites, denning and birthing sites; and
  - 1) Proposed integrated harvest areas.
- 7.2.1.5 Road design and location shall be described for all roads joining harvest areas, and LOC roads to be constructed for extraction of timber from all proposed harvest areas. These road comments include the following:
  - a) Road design and classification;
  - b) Choice of corridor location and width;
  - c) Considerations made for other road users;
  - d) Considerations made for non-timber users; and
  - e) Integration of existing roads into the design.
- 7.2.1.6 Where two or more overlapping timber dispositions shall be harvested, the respective companies shall cooperatively develop an integrated harvest plan. (See section 5.1.1)
- 7.2.2 Where a two-pass harvest is planned, all timber stands in a timber disposition that currently meet the merchantability standards and are near, at, or older than rotation age shall be included in the harvest design. No more than 50% of the merchantable area shall be in first pass blocks.
  - 7.2.2.1 <u>Pine and Deciduous Harvest Area Sizes:</u> Harvest areas in deciduous stands or in stands where pine comprises 40% or more of the merchantable timber volume (evenly distributed throughout the harvest area) may be up to 100 hectares in area unless otherwise approved by Alberta, but shall average no more than 60 hectares.
  - 7.2.2.2 Spruce Cutblock Size: Cutblocks in spruce timber may be clearcut to a maximum area of 24 hectares in patches, or to a maximum area of 32 hectares in strips where no part of the harvest area is further than 150 m from a suitable seed source. When a forest operator with responsibility for reforestation commits, in writing, to treat and plant the harvest area within 24 months of harvesting, the operator may increase the harvest area size to that allowed for pine and deciduous (see 7.2.2.1).

- 7.2.2.3 Subsequent-pass harvest areas may be approved for harvest when previously cut harvest areas are reforested to Survey Manual standards and the following height requirements are met:
  - a. coniferous harvest areas: regeneration has reached 3 m where a two-pass harvest is planned.
  - b. deciduous harvest areas: regeneration has reached 3m in height and ten years have passed since the previous harvest pass.
- 7.2.3 Irregular or natural boundaries shall be employed in the FHP harvest area design. New harvest designs in areas previously harvested shall create natural boundaries.
- 7.2.4 Line of sight shall be minimized where harvest areas are adjacent to accessible permanent Class I, II or III roads. Targets for the limits of sight distance shall be 400 m, but may be exceeded if well justified in FHP.
- 7.2.5 Roadside vegetation shall be protected in harvest areas to limit the line-of-sight distance across the harvest area. To minimize breaks in the vegetation screen, only one road entry point shall be commonly allowed into the harvest area.
- 7.2.6 Direct distance to wildlife hiding cover shall not exceed 200 m.
- 7.2.7 Timber harvesting shall not occur on any area where the likelihood of soil water table increases following harvesting is high, and the risk that the reforested area will not achieve the regeneration standard is also high.
- 7.2.8 Practices required by other disposition holders must be implemented. (e.g., pipeline crossings, road use agreements, operating constraints around power lines).
- 7.2.9 Alberta permanent sample plots shall not be disturbed or harvested unless such action is approved by Alberta. These plots shall also be protected from blowdown.

# 7.3 DEBRIS MANAGEMENT AND WILDFIRE PROTECTION

# **PURPOSE**

To manage the amount and distribution of woody debris left in harvest areas to:

- minimize wildfire risk, particularly near communities
- optimize ecological benefits
- minimize the loss of productive landbase
- to minimize the risk of wildfires, and to improve fire suppression capability.

#### DISCUSSION

Debris or slash accumulation resulting from timber harvest operations must, as a priority, be redistributed or disposed of to minimize the risk of wildfire ignition and spread. However, it is recognized that some retention of debris is valuable from an ecological perspective, and that a reasonable amount of debris retention shall occur to emulate natural forest floor accumulations. Ecological benefits include microtine habitat, furbearer habitat (when piled), and soil nutrient inputs. When debris is maintained, it must be in such a distribution and amount to: 1) minimize wildfire risk as a priority, 2) minimize the amount of productive landbase loss by limiting lost area available for deciduous species suckering, or tree planting, and 3) provide ecological benefit (coarse filter vs. fine filter).

Landscape-level issues regarding the risk of large fires are addressed in the development of the SHS. The FMP shall develop objectives, strategies and tactics that consider the risk of occurrence and spread of fire at the stand and landscape levels.

Opportunities may exist to implement fuel reduction, isolation and conversion on the landscape while accounting for other values. Where applicable, forest operators shall follow the guidelines in the FireSmart Protecting Your Community from Wildfire manual.

Acceptable methods of reducing slash hazards are defined in FPD policy Debris Disposal Requirement for Logging Operations (see Appendix2).

# **GROUND RULES**

- 7.3.1 Slash accumulations resulting from timber harvesting, road, and campsite construction shall be disposed of within 24 months in a manner acceptable to Alberta.
- 7.3.2 Slash fuel accumulation is not permitted within 5 metres of the perimeter of the harvest area. The bordering undisturbed forest floor shall be used as a benchmark to determine what constitutes a significant accumulation. Unacceptable accumulations include piles of trees or non-merchantable timber, and tops or branches deposited during logging that could create fuel ladders for fire bordering the stand (refer to 9.3 for further requirements).
- 7.3.3 Burning operations shall:
  - a) not be conducted during the fire season, unless otherwise approved in the Fire Control Plan in the AOP;
  - b) require a post burning survey to ensure all holdover fires are extinguished.
- 7.3.4 The FHP shall comply with direction provided in Community Firesmart Plans.
- 7.3.5 The fire control plan of the AOP shall contain the following:
  - a) duty roster;
  - b) list of company woodlands personnel and their fire control training;
  - c) key company contacts;
  - d) heavy equipment resource list;
  - e) small hand tool resource list and their location:
  - f) company communication system and numbers and call-signs;
  - g) fire prevention policies;
  - h) fire prevention strategies;
  - i) fire prevention priorities (high values at risk);
  - j) fire operations schedule (i.e. harvesting and silviculture activities within the fire season);
  - k) identification of barriers to fire spread.
- 7.3.6 For ecological benefits within the constraints of the Debris Disposal Policy and safety requirements, debris should be retained as follows:
  - a. Large logs presently on the ground or unmerchantable trees knocked down during harvest, should be left in place.
  - b. Spreading of debris is encouraged.
  - c. Where debris is piled, piles chosen for retention, as a priority should contain larger logs as opposed to fines and branches.

# 7.4 STRUCTURE RETENTION

### **PURPOSE**

To create temporary refuges for forest biota to re-colonize harvest areas.

To maintain snags and live residual trees in harvested areas for biota that depend on these structures following natural disturbances.

To provide wildlife thermal and hiding cover within harvest areas throughout the rotation. To provide wildlife travel corridors within large harvest areas and compartments.

### **DISCUSSION**

Although many types of natural disturbance (fire, floods, avalanches, wind events, insects and disease infestations, and slumps) occur within Alberta's forests, fire is the most common. Virtually all trees within intense fires are killed, but following low and moderate-intensity fires many scattered live trees are present. In addition, within all fire types, fire "skips" or "islands" result in residual patches of live trees remaining within larger burned areas. Following other types of natural disturbances, even higher densities of live trees, and patches of live trees, are present. Approximately 30% of the birds and mammals living in Alberta's forests nest, forage or find shelter within live trees that have a basal diameter greater than 20 cm. Many of these species are able to use single large live trees and residual patches of large live trees that remain after natural disturbances.

The retention of single trees and patches of large live trees in harvest areas makes the harvested areas more similar to burned areas. In addition, residual live trees may create some old forest attributes in young regenerating harvest areas. Many of the birds, mammals, insects, beetles, fungi and nonvascular plant species that live in recently disturbed forests require large snags for food and shelter. This unique biotic community changes rapidly as the snags fall and the downed logs are incorporated into the forest floor. Some biota become rare within ten years following a fire, and many of the early colonizing species have disappeared by the time the stand is twenty years old.

Retaining some large snags within harvest areas creates habitat for some biota associated with naturally disturbed habitat. Additional large snags may be created, by retaining large live trees, as some of these trees will die throughout the rotation. To a large extent, however, it will be necessary to rely on natural disturbances to create abundant large snags for biota that depend on this dead woody material.

Where larger harvest areas are created, it is important to retain a number of individual trees, snags and residual tree patches distributed across the harvest area. These residual tree patches shall be located such that natural features, riparian areas, wildlife features, stand structure and composition, and proximity to standing forests are taken into account to maximize their utility or usefulness by the biotic community.

These ground rules describe the average number of patches per hectare of residual material that will be left within harvested areas of a landscape unit for those where this is not defined in a FMP. There may be zero patches of residual structure in any particular harvest area as long as the amount identified in the TSA is met across the landscape over time.

Current information suggests that ecological benefits are directly proportional to the amount of structure retention; ecological benefits increase with greater levels of structure retention. Larger patches of residual structure generally have more benefits than smaller patches (lower blowdown probability, interior forest characteristics, hiding and thermal cover) and patches generally have more benefit than individual stems.

Where a permanent stream has adjacent shrub/forb or grassy vegetation dominating the 30m adjacent to the stream, it may be desirable to enhance the buffer. Structure retention should be focused on enhancing the buffer if deemed important from a wildlife perspective.

#### GROUND RULES

- 7.4.1. For new harvest areas, an average of 0.2 small patches per hectare by compartment has been achieved.
- 7.4.2. For new harvest areas, an average of 0.02 large patches per hectare by compartment has been achieved.
- 7.4.3. Average number of patches per hectare has been reconciled within 20% by preharvest stratum (conifer, mixedwood, deciduous) within the compartment.
- 7.4.4. Company operations staff have assigned AVI calls to all merchantable large patches.
- 7.4.5. During annual harvest update, areas have been digitized for large patches and small patches have been counted. A random selection of 5% of the small patches has been digitized to assign an average size to the small patches. These areas have been used with the AVI calls to assign appropriate volume stratums and generate volumes.
- 7.4.6. Patches have been classified in the FHP as "to be harvested later" if they are a) readily accessible to a road or to a second pass harvest and, b) their cumulative area is greater than 1 hectare.
- 7.4.7. The forest operator shall, annually in his GDP, report the volume of merchantable deciduous and coniferous permanently retained for structure retention purposes. All operators in an area will collaborate to prepare the Structure Retention Reporting Table which will include volume and chargeability so that AAC drain is understood and ratified by all operators, and accurately reported.
- 7.4.8. Company planners have given consideration to such things as wildlife zones, understory protection or strip cutting potential, proximity to large permanent streams/lakes, harvest area size, edge effect, line of sight issues, and distance to hiding cover when establishing priority areas for patch retention within a compartment. For example, an area to be designed within an elk zone in a river valley would have a relatively high priority for patch retention.
- 7.4.9. Individual trees with poor form for merchantable use unmerchantable trees or clumps of trees, and dead trees will be left where silviculturally and operationally feasible and where worker safety is not compromised. Individual trees are most commonly left along riparian zones where their benefit to the biotic community is maximized.
- 7.4.10. Forest operators have retained forest structure in harvest areas.

The following applies:

- a) Leave larger patches rather than multiple smaller patches.
- b) Leave individual stems of residual structure throughout harvested areas, as available.
- c) Leave as many individual stems of non-merchantable trees, shrubs and snags as operationally and silviculturally feasible.

- I. Leaning snags or trees of non-merchantable species that are greater than 6 m in height that create a safety hazard may be felled to create safe working conditions.
- II. Snags within 40 m of roads, camps, landings, fence lines, power lines and machine maintenance areas may be felled to create safe working conditions
- d) Unsalvaged burnt areas may be used to meet residual structure objectives (i.e., averages) within a compartment.

# 7.5. UNDERSTORY PROTECTION

#### **PURPOSE**

To protect coniferous under storey during timber harvesting and reforestation operations.

### **DISCUSSION**

The main objective of this ground rule is to protect coniferous understories (understory) that will contribute to future forest values. Understory protection must be practiced in all stand types containing white spruce understory, and balsam fir where approved by Alberta. Techniques will vary depending on the characteristics of the understory.

There are two levels of understory protection. Avoidance protection is carried out where understory is of lower value for timber objectives. Wind buffering tactics and pre-planning are not specifically required for avoidance protection. Planned protection is carried out where understory is of high value. Planned protection requires wind-buffering tactics utilizing structure retention, and pre-planned strip harvest/skid trails.

The following factors shall be considered when planning for protection of understories:

- 1. Landbase Assignment From Approved FMP coniferous or deciduous
- 2. **Inventory limitations.** Where the type of inventory (i.e. AVI) was not adequate for under storey identification this potentially resulted in poor land base assignments. In these situations, supplementary information, if available (i.e. leaf-off photography) will be utilized to identify and protect understory.
- 3. **Understory Characteristics**: species, density and height, the health and vigour of the understory, the size and wind permeability of the crown, greater than 50% live crown, and height-diameter ratio (slenderness coefficient). ). Planned protection is required where:
  - a) Understory height is greater than or equal to 8 meters and density is greater than 300 stems per hectare or where.
  - b) Understory height is equal to or less than 7 meters and density is equal to or greater than 500 stems per hectare.
  - c) Avoidance protection is required for all lower densities.
- 4. **Site Conditions** soil conditions that may limit rooting (e.g., depth to water table), topographic features that may enhance or diminish wind-firmness, adjacent stand features and impacts on understory wind firmness.

# **GROUND RULES**

- 7.5.1. The FHP gives a preliminary description of where planned understory protection shall take place. The company shall further refine the location and methods prior to operations.
- 7.5.2. The best available inventory or leaf-off photography has been used to identify and protect understory. The owner of the inventory or photography has provided it to other operators for planning purposes.
- 7.5.3. In planned understory protection areas, appropriate tools such as leaf-off photography, ground truthing, and/or a strip cruise have been used to identify and protect understory. The post-harvest strip cruise has not been done until at least 3 months after harvest to account for post-harvest blowdown.
- 7.5.4. For planned understory protection a minimum of one half (50%) of the total number of acceptable stems (preharvest) in an understory have been retained without harvest damage.
- 7.5.5. Pre-harvest acceptable stems are 2 metres or more in height, have 50% or more live crown, are of good health and vigour, and are crop trees as defined by the Survey Manual.
- 7.5.6. Post-harvest acceptable stems have 50% or more live crown and less than 25% of the crown lost due to top breakage, bole scars (bark removed to the cambium) less than 10 cm (vertical length) and less than 20% of the bole circumference, and are crop trees as defined by the Survey Manual.
- 7.5.7. Understory discovered in the field, but not previously identified has been protected as per protection level required. ie. avoidance or planned.
- 7.5.8. Understory 'avoidance has been practiced on all landbase except that described in 7.5.1. Avoidance techniques are used for stands with highly aggregated (clumped) and/or low-density understory distribution. Wind buffering not specifically preplanned.
- 7.5.9. A post harvest regeneration survey has been conducted 3 5 years after harvest on deciduous landbase or 4-8 years after harvest on conifer landbase. This survey is intended to assess success of protection and to determine yield curve assignments. On the coniferous landbase the regeneration standard shall be as approved by Alberta. On the deciduous landbase, the regeneration standard shall be the deciduous standard in the Survey Manual.

# 7.6 FISHERIES AND THE AQUATIC ENVIRONMENT

### **PURPOSE**

To conduct timber operations in a manner that shall minimally affect:

- The health, diversity and natural distribution of aquatic biota;
- The quantity and productive capacity of the aquatic environment, including fish habitat, and:
- Fisheries management objectives identified in the FMP.

### DISCUSSION

Current provincial and federal legislation require that the aquatic environment and fisheries resources in Alberta must be protected.

Timber operations can directly affect the aquatic environment and fish habitat in a number of ways. Tree removal in riparian areas and along stream banks can alter light intensity, nutrient supply, sediment inputs, water temperatures, stream bank stability and recruitment of large woody debris to the watercourse. Watercourse crossings, if not properly designed, can create physical barriers to the movement of fish and other aquatic biota along watercourses. Roads and ditches can intercept and transport sediments from the upland source to crossing sites where they are deposited in the watercourse. Upland timber harvesting can also affect watershed water yield and flow regimes. These effects can lead to changes in aquatic primary productivity, food-web pathways, aquatic species abundance and distribution, and channel morphology.

The primary strategy for maintenance and protection of the aquatic environment and fish habitat values is to maintain treed buffers along watercourses and water bodies and adopt rigorous watercourse crossing and erosion control measures. Alternate management proposals for riparian areas would be considered to support aquatic environment and fisheries management objectives in the area, where acceptable to Alberta.

Authorizations by Alberta do not imply authorization under federal legislation and requirements, notably the federal Fisheries Act. The proponent must seek advice and approvals of the federal agencies (Department of Fisheries and Oceans) regarding federal legislation requirements.

Additional ground rules for any work carried out in and around watercourses are found in section 11.4 – Watercourse Crossings.

### **GROUND RULES**

- 7.6.1 All waterbodies and watercourses are presumed to be fish bearing or support fish-bearing habitat. However, the company may confirm the distribution of fish and fish habitat within the planning areas by:
  - a) Checking the Fisheries Management Information System (FMIS), Water Act Codes of Practice and fisheries inventory data, or
  - b) Conducting new inventories, or
  - c) Consulting with the appropriate Area Fisheries Management Biologist.
- 7.6.2 For any activity that disturbs or alters the bed and banks of a fish-bearing waterbody, an assessment of the potential effects on fish and fish habitat has been conducted by an individual with expertise in fisheries and aquatic assessment methods and habitat mitigation measures. For assessment requirements and methods, refer to Schedule 4 of the Code of Practice for Watercourse Crossings Guidelines for Complying with the Code of Practice for Watercourse crossings.

# 7.7 SPECIES OF SPECIAL MANAGEMENT CONCERN

### **PURPOSE**

To conduct planning and timber operations in a manner that shall:

- Conserve and plan for an agreed upon level of effective habitat for species of special management concern including woodland caribou, grizzly bear, trumpeter swan and others as determined by Alberta from time to time.
- Maintain the effective habitats for ungulates in river valley environments.

# **Ground Rules**

# 7.7.1 Woodland Caribou, Grizzly Bear, and Ungulate Habitat in River Valleys

- 7.7.1.1 To the extent possible, all new access roads must follow existing disturbances, unless doing so will compromise options for subsequent access management or wildlife objectives (i.e., "traditional access" issues).
- 7.7.1.2 Preference shall be given to development and use of winter (frozen ground) roads since this reduces negative impacts on wildlife permits minimization of long-term infrastructure, and facilities reclamation.
- 7.7.1.3 It is recognized that in some cases work will occur throughout the winter season to take advantage of frozen ground access. Frozen ground operations using frozen ground roads take precedent over early-in/early-out. Completing operations in ungulate habitat areas early in the winter season remains a management objective.
- 7.7.1.4 As an alternative to winter (frozen ground) roads, summer roads may be developed and used, subject to the following:
  - a) Road width and grade shall be minimized. Preferentially, summer roads shall be temporary "dry weather" routes, with use suspended when ground conditions are unfavourable.
  - b) Summer harvesting areas shall preferentially be located outside of Caribou and Grizzly range as well as outside of Ungulate Habitat in River Valleys, or as an alternative, in proximity to previously existing all-weather access roads to assist in reducing the need for new summer access routes. As an alternative, summer harvesting in more remote areas shall have hauling deferred to take advantage of frozen ground conditions.
- 7.7.1.5 Except where identified and agreed upon within the FHP, only temporary access roads shall be used.
- 7.7.1.6 Roads shall be built no sooner than one year prior to harvesting operations. Temporary roads shall be re-contoured and reclaimed (and potentially reforested) within 18 months of completion of harvesting and hauling operations, unless otherwise agreed to in the operating schedule.
- 7.7.1.7 As agreed to between the company and Alberta, effective forms of public access control for highway vehicles shall be maintained. Control of highway vehicle use of any open temporary or permanent access route may be required. All "non-traditional" (define in glossary) access routes that are open must have measures in place to prevent highway vehicle traffic. Options for access

management on "traditional" routes must be considered during the CA or FHP. The need for options to manage off highway vehicle traffic must be considered in the CA or FHP. See section 11.5 for more detail on Access Management.

7.7.1.8 Reclamation techniques used on access routes must strive to prevent highway vehicle use and attempt to limit off-highway vehicle use.

# **Woodland Caribou**

### **DISCUSSION**

The FMP strategies and SHS shall describe the harvesting program that will create the desired future forest, taking into consideration the full range of values including habitat for species of special management concern.

Woodland caribou are classified as a "Threatened" species under both the Alberta Wildlife Act and the National COSEWIC/RENEW system. The Federal Species at Risk Act (SARA) shall apply to woodland caribou in Alberta. The "1996/97 Operating Guidelines for Industrial Activity in Caribou Ranges in West Central Alberta" and the "2001 Boreal Caribou Committee Strategic Plan and Industrial Guidelines for Boreal Caribou Ranges in Northern Alberta" provide background, intent, and specific direction for managing industrial work on caribou range. Both national and provincial woodland caribou recovery processes have been initiated which may have implications for timber harvesting in Alberta. Woodland caribou range is delineated on provincial land use referral maps.

Timber operations and management in caribou range can affect caribou populations and habitat directly or indirectly and in four main ways: 1) creating and maintaining public access routes, 2) altering natural and human-caused mortality rates on caribou populations (both through access route development and habitat changes), 3) altering the amount, quality, and effectiveness of caribou habitat, and 4) displacing and causing undue sensory disturbance to individual caribou. All of the four factors are consequential for caribou conservation; however, predation rates and habitat changes are of primary concern.

The negative effects of creating and maintaining access routes (public travel, predation, reduced habitat effectiveness, disturbance and displacement) shall be managed by planning the amount, tenure and class of new access routes (roads), and by reviewing and acting upon management options (i.e., access management, abandonment, reclamation) for existing routes.

# **GROUND RULES**

#### 7.7.2 Woodland Caribou

# Planning

- 7.7.2.1 If not addressed in the approved FMP and SHS strategies, a CA must be completed that addresses the following issues:
  - a. Provide an agreed upon habitat supply forecast including the amount, type, and spatial arrangement of Caribou habitat.
  - b. The location of all proposed harvest areas.
  - c. Options for partial harvest systems.
  - d. The amount, alignment, standard (road type) and longevity (tenure) of all access roads.
  - e. Use of, and improvements to, existing access roads.
  - f. Access road reclamation plan and schedule, which shall also consider options for reforestation of roads. This shall take into account reclamation options for existing ("traditional") access routes.
  - g. Measures to achieve public and industrial access management.
  - h. Operating schedule (road construction, harvesting, silviculture).
  - i. Protection of key caribou habitat features (as identified by Alberta and company).
  - j. Terrestrial lichen management strategies (in relation to both harvesting system and silviculture prescription).
  - k. Proposed summer operations.
- 7.7.2.2 Silvicultural prescriptions shall strive to limit non-coniferous shrub and tree regeneration in habitats dominated by coniferous species prior to harvest, and where regeneration to coniferous-dominant stands is planned. Silvicultural prescriptions shall strive to protect existing terrestrial lichens, and facilitate terrestrial lichen regeneration. (see section 8.0 for silvicultural prescription requirements)
- 7.7.2.3 A sufficient amount of habitat (considering both habitat quality and effectiveness) must be maintained at all times within the caribou ranges. The FMP shall provide direction of the amount, configuration and location/adjacency of harvest areas and older seral stage retention areas, and on rate of harvest.
- 7.7.2.4 Harvesting operations shall be "concentrated" spatially within caribou range. Provided green-up requirements are met (unless otherwise approved by Alberta), reserve harvest area harvesting within previously existing two or three-pass harvest designs within caribou range shall occur prior to new harvest areas being opened up.
- 7.7.2.5 In reserve harvest areas, special consideration must occur during the CA if green-up requirements have not been met or if the resulting post-harvest opening size will exceed 1000 hectares. Special planning and operational tactics shall be defined to address potential watershed and reforestation concerns. This could include providing supporting documentation and applying innovative techniques to promote snow catch and reduce impacts of wind exposure.
- 7.7.2.6 New harvest areas in caribou ranges shall be no larger than 1000 hectares.
- 7.7.2.7 Structure must be left within harvest areas situated in caribou range, and shall form part of the 1000-hectare maximum area of harvest. Retention patches shall

- be used in large harvest areas to protect areas of concentrated terrestrial lichen growth, and reduce, watershed, aesthetic, and wildlife related concerns.
- 7.7.2.8 Areas of concentrated terrestrial lichen growth (where terrestrial lichens are the predominant ground cover) within proposed harvest areas must be delineated in the FHP. DHAPs which identify protection measures must be provided to the operator for these areas. Structure retention in harvest areas within the Caribou range should focus on these lichen areas. Alberta may request a review of these plans at any time.
- 7.7.2.9 Winter operations are preferred to protect existing terrestrial lichen growth within harvest areas, and to retain lichen propagules.
- 7.7.2.10 Harvest area boundaries shall be based upon natural stand edges breaks in topography, and other natural features.
- 7.7.2.11 While maintaining safety, Class roads within caribou zones shall have narrower and more temporary road surfaces than those built to road standards outlined in Table 3. Table 3A provides guidance towards achieving these objectives. The goal is for development frozen ground access to minimize grade development.
- 7.7.2.12 Summer harvesting areas shall preferentially be located outside of caribou range or if within caribou range, be located in proximity to previously existing all-weather access roads to assist in reducing the need for new summer access routes. As an alternative, summer harvesting in more remote areas shall have hauling deferred to take advantage of frozen ground conditions.

# **Grizzly Bear**

# DISCUSSION

The SHS and FMP shall address the harvesting program that is agreed will create the desired future forest, taking into consideration the full range of values including habitat for species of special management concern.

Grizzly bears are classified as a "May be at Risk" species under the Alberta Wildlife Act and as a species of "Special Concern" under the national COSEWIC system. The Federal Species at Risk Act (SARA) shall apply to grizzly bears in Alberta. A provincial grizzly bear recovery process has been initiated which may have implications for timber harvest in Alberta.

Timber operations in grizzly bear range can affect grizzly bear populations directly or indirectly in three main ways: 1) altering natural and human caused bear mortality rates through the creation and maintenance of access routes 2) altering the amount, quality, and effectiveness of grizzly bear habitat, and 3) displacing and causing undue sensory disturbance to individual grizzly bears.

Landscape level planning is necessary to ensure the availability of effective habitat and managing mortality risk for grizzly bears. The indicators of suitable landscape conditions for grizzly bears are habitat effectiveness, security areas, road density and habitat connectivity. Specific strategies for landscape planning for grizzly bear shall be agreed upon in the FMP and at the (FHP) level.

It has been determined that access routes in key grizzly habitat have negative effects on grizzly bear populations through increased mortality rates, disturbance and displacement. These negative effects shall be managed by minimizing the amount, tenure and class of new access roads, and by reviewing and acting upon management options (i.e., access management, reclamation strategies for existing routes, avoiding or minimizing access development in key grizzly bear habitat and by using grizzly bear habitat maps, as provided by the Department in planning new access).

#### **GROUND RULES**

#### 7.7.3 Grizzly Bear

The following ground rules are to be implemented in key grizzly bear habitat.

## **Planning**

- 7.7.3.1 Companies shall minimize the amount, class, and tenure of roads in identified key grizzly bear habitat.
- 7.7.3.2 Where possible, summer roads and crossings should attempt to avoid riparian corridors. Those routes that lie within riparian corridors shall minimize the ROW width and reduce vehicle speeds through construction standards and company operating procedures.
- 7.7.3.3 Roads, skid trails, landings and campsites shall be located where they avoid natural meadows and den locations.
- 7.7.3.4 The FMP shall provide guidance on the distribution of harvest area sizes.
- 7.7.3.5 Known or discovered den sites shall be buffered from harvest area boundaries with a minimum of 100 m.
- 7.7.3.6 Harvest areas exceeding 100ha shall use structure retention patches to assist as movement corridors through the harvest area and along the riparian areas.
- 7.7.3.7 Structure retention areas shall be used in harvest areas to protect areas of known concentrated berry growth, and provide hiding cover and connectivity to forest patches. Harvest area boundaries shall be based upon natural stand edges, breaks in topography, and other natural features.

# **Trumpeter Swan**

# **DISCUSSION**

The FHP shall describe the harvesting program that is agreed will create the desired future forest, taking into consideration the full range of values including habitat for species of special management concern.

Trumpeter swans are classified as a "Threatened" species under the Alberta Wildlife Act. The Recommended Land Use Guidelines for Trumpeter Swan Habitat in Alberta" located at <a href="http://www3.gov.ab.ca/srd/fw/landuse/index.html">http://www3.gov.ab.ca/srd/fw/landuse/index.html</a> provides background, intent, and specific direction for managing industrial work near trumpeter swan breeding wetlands. Locations of breeding wetlands are found on provincial land use referral maps. A provincial trumpeter swan recovery process has been initiated which may have implications for timber harvest in Alberta.

Trumpeter swans are sensitive to human disturbance, and human activity in breeding areas may decrease survival of eggs or cygnets. Trumpeter swans that are disturbed may not nest or may abandon an existing nest. Therefore, the breeding population continues to be dependent on current management practices and habitat protection.

Timber harvest planning and operating ground rules must reflect the sensitive nature of this species. These operating rules serve three primary purposes:

- a) protection of the long-term integrity and productivity of trumpeter swan breeding habitat;
- b) avoidance of industrial disturbance to trumpeter swans during nesting and rearing of cygnets; and
- c) minimize the access created near swan lakes to reduce the potential for secondary disturbance of trumpeter swans from recreational use.

During the period from April 1 to Sept. 30, low-level (<2000 feet) aircraft flights may disturb trumpeter swans. Low-level aircraft flights are discouraged over identified trumpeter swan lakes or water bodies.

### **GROUND RULES**

### 7.7.4 Trumpeter Swan

- 7.7.4.1 A 200m-treed buffer adjacent to the lake shall be left on identified Trumpeter Swan lakes or water bodies.
- 7.7.4.2 Prior to submission of the FHP, a Trumpeter Swan protection plan shall be developed between the company and Fish and Wildlife to determine site-specific measures for each specific lake. The plan shall contain the following:
  - a) Additional protection has been provided for Trumpeter Swan lakes for areas approximately 300m out from the 200 m treed buffer,
  - b) Reclamation that reduces the potential for future vehicular access,
  - c) Conditions regarding the application of herbicides,
  - d) Attempts to limit maximum line of sight to 100m,
  - e) Unless otherwise approved by Alberta, attempts to retain sufficient structure to contribute to a "forested" habitat in this zone are encouraged. Techniques that limit line of sight and contribute to the treed buffer of the wetland are encouraged.
- 7.7.4.3 Harvesting, hauling, road building or scarification activity within 800 m of the edge of the woody vegetation adjacent to identified trumpeter swan lakes or water bodies has not been conducted from April 1 to Sept. 30.
- 7.7.4.4 Unless otherwise agreed to by Alberta, long-term infrastructure (roads and camps) shall not be developed within 500 m of the edge of the woody vegetation adjacent to the identified trumpeter swan water bodies.

Only temporary winter roads shall be permitted within the 500m buffer.

# **Ungulate Habitat in Major River Valleys**

#### DISCUSSION

For deer, elk and moose in Alberta, key winter range is often found, in river valleys. These landforms contain the topographic variation and site productivity conditions that provide winter foraging conditions in proximity to forest and topographic cover. Also, south-facing valley slopes have relatively lower snow accumulations and warmer bedding sites. The valley landform itself provides protection from high wind chills. Traditional, high use and high quality winter ranges have been identified and mapped (provincial land use referral maps) on the basis of several

decades of winter aerial population surveys, supplemented by habitat assessments using aerial photo interpretation and ground surveys.

Key ungulate winter ranges play a disproportionately large role, given their localized size and distribution, in maintaining the overall productivity of regional ungulate populations. These ranges ensure that a significant proportion of the breeding population survives to the next year. Females not only have to survive, they have to be in good enough shape in the spring to provide a healthy new crop of young.

The "Recommended Land Use Guidelines for Ungulate Habitat in Key Winter Ranges" located at http://www3.gov.ab.ca/srd/fw/landuse/index.html provides background, intent, and specific direction for managing industrial work in these habitats.

Habitat effectiveness, including maintenance of thermal cover, foraging areas and escape cover is important for ungulates. Timber operations within and adjacent to key wintering areas adds stress and increases energy drain for animals. They may be forced to move about unnecessarily and even relocate too less favourable habitat. This becomes an increasingly significant factor as winter progresses. Activities associated with timber harvest may also create temporary and permanent access that exposes animals to additional non-industrial disturbances, increased levels of harvest from licensed and non-licensed hunting, and to increased predator efficiency.

In the interest of maintaining productive ungulate populations, operating ground rules must reflect an understanding of the biology of these animals and the importance of their key winter ranges. These must serve two primary purposes:

- a. protection of the long term integrity and productivity of key ungulate winter ranges, and:
- b. avoidance of direct and indirect disturbance to animals that are using these winter ranges during the mid-to late-winter period.

#### **Ground Rules**

# 7.7.5 Ungulate Habitat in Major River Valleys

- 7.7.5.1 The FMP and SHS shall provide direction on the location/adjacency of harvest areas and retention areas, and on rate of harvest.
- 7.7.5.2 The amount, tenure and class of new access roads shall be minimized and consistent with the land use objectives in regionally defined key wildlife zones (regional LFD land use referral maps). Access development will strive to minimize new human infrastructure.
- 7.7.5.3 The alignment and standard of new long-term and permanent access roads must be identified and agreed upon within the long-term access plan. New long-term and permanent access roads shall not be developed below the valley "breaks" of rivers, except in isolated cases for river crossings.
- 7.7.5.4 Any proposed new crossings of rivers and creeks must be identified and agreed upon within the Access Management Plan; new permanent crossings shall be avoided.
- 7.7.5.5 Where possible all access roads shall avoid known key habitat features.
- 7.7.5.6 Use of existing access roads must be described in the FHP, with particular reference to public access management, any proposed road improvements and ongoing maintenance. Potential opportunities for partial or complete route closure and/or reclamation following planned harvesting and silviculture shall be discussed.

- 7.7.5.7 Unless otherwise agreed to by Alberta, timber operations shall be conducted outside of the period Jan. 15 to April 30.
- 7.7.5.8 Known willow areas shall be maintained in harvest areas during timber operations.
- 7.7.5.9 Stand tending activities shall only remove competing deciduous vegetative growth that interferes with free-to-grow standards. The intent is to maintain browse availability.

# **Other Species**

### DISCUSSION

Additional habitats of selected wildlife species require maintenance of undisturbed habitats, e.g., breeding or denning locations. These species require specific sites in order to complete all or part of their life cycles.

# 7.7.6 Other Species

- 7.7.6.1 Sensitive sites listed below shall be protected by retention of an undisturbed, forested buffer (or other management technique) from the edge of the opening associated with these sites, or from the centre of sites without openings. Both Alberta and the forest operator shall make a reasonable effort to identify sensitive sites in the FHP. Sites discovered in the field shall receive the same buffer as those sites previously identified in planning. Buffer widths and duration shall be agreed to in the FHP.
- 7.7.6.2 In the event that site-specific buffers or other management techniques are not agreed to in the FMP and FHP, the following buffer widths shall apply:

Sensitive Site	Width of
	Forested Buffer
Breeding Sites and Hibernacula of Species At Risk	100 m
Salamanders, Amphibians and Reptiles	
Bat Hibernacula	100 m
Colonial Bird Nesting Area	100 m
Sandhill Crane Nesting Area	100 m
Wolverine Den	100 m
Mineral Licks	100 m
Raptor Nest Tree	100 m
Natural Springs and Beaver Ponds with no outflow channel	20 m-vegetated
Outflow channel	

# 8.0 SILVICULTURE

### **PURPOSE**

To plan and implement silvicultural practices that result in reforested stands that meet approved regeneration standards.

### DISCUSSION

A reforestation program is required by Alberta under TMR 143.1. The reforestation program is a component of the Annual Operating Plan and contains reforestation prescriptions by stratum, and a schedule of treatments for the upcoming year. The proposed reforestation program provides a link between reforestation operations and the FMP. The reforestation program must be based on the most current knowledge of treatments (by stratum) which lead to reforestation success in terms of reforestation standards. Reforestation prescriptions are a critical point in the sustainable forest management planning system where growth and yield stratum targets from the FMP are delivered through well-planned silviculture treatments. Knowledge of how sites respond to different treatments result in better treatments, and greater probability of success in meeting growth and yield stratum targets, for height, stocking, density and ultimately, stratum volumes.

An acceptable silvicultural process includes:

- Site assessment (pre or post harvest);
- A prescription table or 'matrix' of silviculture treatments or tactics for specific strata;
- Regeneration standards based on yield curve stratum targets;
- An annual treatment schedule of activities; and
- An assessment/survey system, and feedback mechanisms to ensure regeneration data is
  used to refine the prescription matrix and, in conjunction with all data sources (including
  permanent sample plot information), the regeneration standards and post harvest growth
  and yield assumptions.

#### **GROUND RULES**

## 8.1 PLANNING

- 8.1.1 The conditions outlined by Alberta must be met prior to planning reforestation of balsam fir or alpine fir as an acceptable species. See Directive 2001-01 or successors.
- 8.1.2 Harvest layouts bordering previously harvested areas shall avoid damaging regeneration.
- 8.1.3 Reforestation timelines prescribed by Alberta shall begin at the start of the timber year following the end of the timber year when the harvest area has received skid clearance from Alberta, or from a company representative pursuant to a self-inspection agreement between the company and Alberta.
- 8.1.4 The Alberta Forest Genetics Resource Management Standards (FGRM) shall be adhered to in all silviculture planning and operations. The standards specify rules for seed and vegetative material collection, registration, storage, handling, and testing for improved stock.

# 8.2 REFORESTATION PROGRAM

- 8.2.1 The reforestation program, which is part of the AOP, shall be submitted:
  - a) Before March 1 for silviculture operations commencing between May 1 and October 31, or
  - b) Before September 1 for silviculture operations commencing between November 1 and April 30, or
  - c) As otherwise specified in an FMA, or at a time agreed to by Alberta.
- **8.2.2 Harvest areas (openings) shall be clearly identified.** E.g. maps, spatial files, or delineation on the ground through visual markings.

# 8.2.3 The reforestation program shall include the following components and information:

- a) Opening number and Silviculture Prescription;
- b) Proposed Silviculture Treatment Schedule;
- c) Maps as requested by Alberta; and
- d) Proposed blocks for declaration in lieu of survey and re-treatment.

## a. Opening number and Silviculture Prescription

The Forest Management Plan contains a Silviculture Strategy table for prescriptions specific to different forest stratum. Changes to the approved strategy in the FMP are outlined in the AOP.

Proposals for herbicide application shall be submitted for approval in accordance with approved vegetation management strategies and Alberta requirements. (see Herbicide Reference Manual). Herbicide proposals are a component of the reforestation program in the AOP, but may be submitted separately from the AOP.

Commercial thinning proposals shall be submitted for approval as part of the AOP unless otherwise agreed by Alberta, in accordance with Alberta's requirements.

## b. Proposed Silviculture Treatment Schedule

The Silviculture Treatment Schedule shall contain the following information:

- Opening number
- A list of harvest areas and the estimated area (ha) to be treated.
- The reforestation stratum standard for each harvest area (see below for more detail)
- Season or date of activity summer vs. winter

The following proposed reforestation activities for each harvest area (or stand) shall be listed:

- I. Site Preparation mechanical or chemical treatment
- II. Planting primary species, density range, and notification if outside approved seed zone
- III. Seeding species and notification if outside approved seed zone
- IV. Leave for Natural species
- V. Manual Tending Type (cleaning vs spacing or combination)
- VI. Fertilization type of fertilizer

- VII. Herbicide/Insecticide application type of chemical and method (ground vs. aerial) and target species for insecticide
- VIII. Commercial Thinning
- IX. Regeneration surveys establishment and performance
- X. Cone/cuttings collection (if unknown, Alberta shall be notified regarding collections as per the 'Standards for Tree Improvement in Alberta)
- XI. Let it grow as a retreatment strategy

Should the proposed reforestation activities for a harvest area change after AOP approval, the following items require an amendment to the AOP:

- o Changing to a treatment not approved in the silviculture strategy table for the specific stratum.
- o Additional harvest areas to be treated by any means of treatment

The remaining changes require notification to Alberta through ARIS reporting. If a harvest area is declared sensitive, the forest operator shall provide additional information beyond the strategic and tactical levels (see section 3.4.11). This information shall include the actual techniques (e.g., type of site preparation machine) and their expected impact on the harvest area attribute(s) that make it a sensitive site (e.g., providing frequent furrow trenching breaks on down hill run to reduce erosion).

Note that proposals to deploy seed or vegetative material outside the seed zone or breeding region require prior approval of the Provincial Seed Officer at the Alberta Tree Improvement and Seed Centre.

Sample Silviculture Treatment Schedule

Opening Number (ARIS)	Harvest Area (ha)	Prelimi nary Strata Declara tion	Activity	Activity Area (ha)	Season	Comment
HARN004- 001	10	С	Mounding	4	Winter	

# c. Map

As part of the reforestation program, a map may be requested (At Alberta's discretion, the FHP map may be used) that identifies:

- I. All harvest areas to be treated,
- II. And all roads and stream crossings to be constructed or used (designating their season of use).
- d. A listing of harvest areas where a declaration is proposed in lieu of a survey for areas not likely to meet regeneration standards (per TM Reg 141.9) and harvest areas where re-treatment is proposed (per TM Reg 142.1.)
  - I. Blocks where 'let it grow' is the retreatment strategy will require survey information supporting re-treatment rationale.
  - II. May be submitted for review and approval at any time throughout the year for approval to ensure timeliness of treatments.

See Section 12.0 REPORTING for reforestation activity reporting requirements.

# 8.3 SILVICULTURE OPERATIONS

- 8.3.1 Site preparation and other silviculture activities must follow the same AOP conditions and ground rule standards that apply to timber operations (i.e., stream crossing requirements, watercourse buffers, tree/understory retention, and Forest Soils Conservation Guidelines).
- 8.3.2 All forest operators who are responsible for reforesting their timber disposition shall treat all harvest areas within two years from the end of the timber year when the harvest area received skid clearance. Non-stocked openings shall be treated within one year from the end of the timber year in which a declaration was submitted.
- 8.3.3 Establishment and performance regeneration surveys shall be conducted according to the procedures in the Alberta Regeneration Survey Manual, (May 2003 or successors) unless alternate survey methods have been approved by Alberta.
- 8.3.4 Herbicide, pesticide and fungicide use shall be performed in accordance with Alberta requirements.
- 8.3.5 Site preparation equipment shall be cleaned and free of restricted and noxious weed seed or plant parts before entry into the working area or before mobilizing between projects according to Alberta requirements.
- 8.3.6 Planting boxes shall be disposed of within 24 months of logging (skid clearance) and shall be removed to an appropriate disposal facility if ground access exists or the block does not contain any debris piles. If ground access does not exist, boxes may be securely placed within existing debris piles for disposal by burning. All plastic shall be removed from boxes and disposed of at an approved waste disposal site prior to burning. Based on past operator compliance to this rule, Alberta may place a condition in the AOP for removal of all planting boxes.

# <u>9.0 SOILS</u>

#### **PURPOSE**

To conduct timber harvest, road construction, reforestation and reclamation operations in a way that shall:

- Minimize the potential for soil erosion,
- Prevent soil, logging debris and deleterious substances from entering watercourses, and
- Ensure that the capability of the site to support healthy forest tree growth is maintained.

#### DISCUSSION

Minimizing soil displacement, compaction and rutting/puddling during road construction, harvesting, and silvicultural operations is a primary concern. Soils are most at risk of compaction and rutting/puddling when the soil is moist or wet, with the more poorly drained soils remaining wetter longer. The soils are equally at risk in the winter months if they are wet and the soil has not frozen, which is a common occurrence. Rehabilitation of compacted soil in harvest areas (off – road) is seldom an option because they are generally wet and additional machine traffic will often cause more soil damage. Therefore, protection of soil is best achieved in choice of equipment, staff training and advanced planning of operations. In terms of advanced planning, it is recommended that a pre-harvest site assessment include the evaluation of soil drainage class across the harvest area delineating sensitive areas with imperfectly and poorly drained soils. Management of field operations shall involve operating on soils when they are as dry as possible. The weather and percentage of sensitive areas in the harvest area shall be taken into account when scheduling areas for harvesting. Following a long dry period in summer, the sensitive sites shall be scheduled accordingly.

#### **GROUND RULES**

#### **Harvest planning**

- 9.1 Areas susceptible to rutting, puddling or compaction shall be avoided when planning temporary roads, decks, landings and skidding patterns.
- 9.2 Areas susceptible to rutting, puddling or compaction shall be harvested during dry or frozen conditions (e.g., harvest areas with predominantly imperfectly-poorly drained soils).
- 9.3 Where an approved silvicultural strategy does not exist for reforestation of disturbed soil, the total area covered by temporary roads, bared landing or camp areas, and displaced soil created by timber harvesting operations shall not exceed five percent of each harvest area without prior approval of Alberta. Disturbance is measured using length x average width.

#### Harvesting

- 9.4 Operations shall not occur during heavy rainfall or when soil conditions are above field capacity (saturated).
- **9.5** Minimize machine traffic on sensitive areas, depending on soil susceptibility to disturbance according to the results of a hand test. (see figure 2).

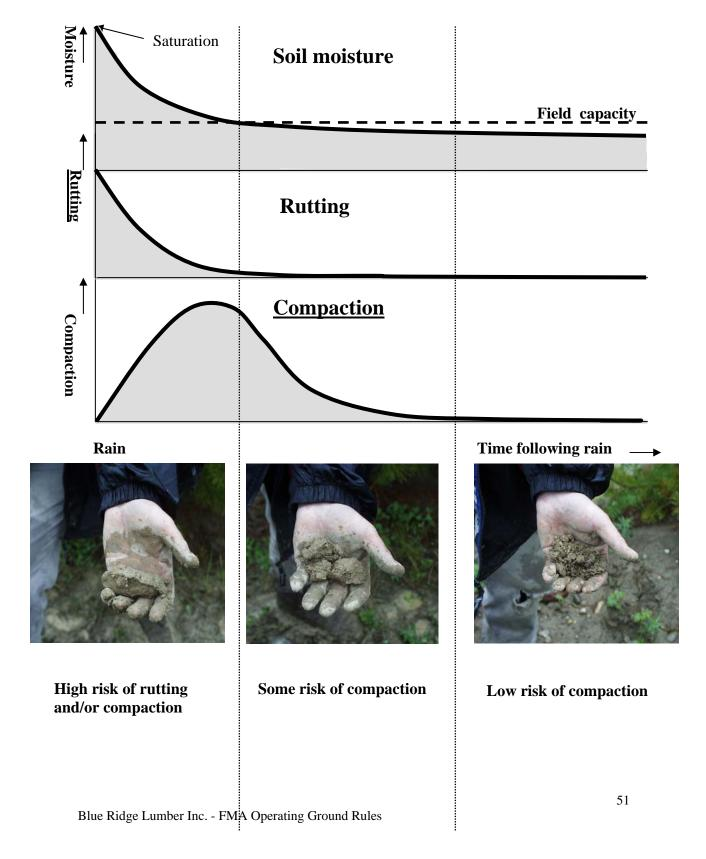
- 9.6 Operations shall cease when instances of multiple ruts in a limited area are created during unfavourable ground conditions. Ruts are measured using the linear transect system as defined in the Forest Soils Conservation Guidelines.
- 9.7 During road construction, erosion and soil disturbance shall be limited. Effort shall be made to retain organic matter and soil nutrients for reclamation.

### Post-harvest reclamation/reforestation

- 9.8 Site preparation creating linear disturbance patterns, shall be oriented to minimize channelling of water downslope.
- **9.9** Roads within harvest areas that are no longer required shall be reclaimed and reforested.

Figure 2: Soil Compaction and Rutting Risk Diagram-Change in soil moisture and susceptibility to compaction and rutting following rainfall

Courtesy of Andrei Startsev, Alberta Research Council



# **10.0 FOREST HEALTH/ PROTECTION**

# 10.1 INSECT AND DISEASE

#### **PURPOSE**

To minimize the risk of occurrence, and spread of insects and disease, which have the potential to impact forest management objectives.

To prioritize the salvage of timber damaged by insects and disease.

#### DISCUSSION

The impact of certain insects and diseases shall be addressed when planning harvesting, silviculture operations, and surveys. Several biotic and abiotic forest health agents affect the growth and survival of trees. Each agent poses a threat to the forest. Priority for management shall be given to those agents that have the greatest impact or could potentially cause the most damage by:

- a) Increasing the wildfire hazard
- b) Reduction or loss of merchantable volume
- c) Detracting from landscape aesthetics

### **GROUND RULES**

- 10.1.1 Harvest plans and operations shall be prioritized in stands with insect and disease issues. Variance from the SHS to address insect or disease issues may be acceptable if approved by Alberta. Infected and infested stands shall be ranked based on the type and intensity of insect and disease present, or the presence of dead trees. Stands or trees shall be ranked for treatment or harvest as follows:
  - **Rank 1:** Stands or trees with the presence of mountain pine beetles or spruce beetles.
  - **Rank 2:** Stands with a significant number of dead or dying trees resulting from fire, insects or disease, and windthrow.
  - **Rank 3:** Stands infected with mistletoe, spruce budworm, forest tent caterpillar, root disease (Tomentosis, Armillaria) or jack pine budworm.
  - **Rank 4:** Stands infected with needle cast, Western gall rust, and root collar weevils, Atropellis or other miscellaneous forest health agents.

# 10.1.2 Management tactics are based on the Forest Protection ranking as follows:

**Rank 1 stands or trees:** Control Measures must be undertaken before adult beetles take flight, either through harvest or single tree treatment. Alberta and forest operators shall work co-operatively to prevent spread through aggressive action.

**Rank 2 stands:** Shall be addressed through salvage planning process (see section 3.6, Salvage Planning). Highly unpredictable spread therefore, salvage planning is initiated.

**Rank 3 stands:** To manage dwarf mistletoe operators shall:

- Create a 20 m wide mistletoe-free zone adjacent to the harvest area, or
- Create a 20 m wide non-host buffer beside the harvest area perimeter, or
- Reforest the harvest area to a non-host species.

Any wildlife tree patches shall consist of non-pine species where possible. For other pests, contact Alberta.

**Rank 4 stands:** Regenerated stands requiring treatment due to infestation from Western gall rust or root collar weevils shall contact Alberta.

- 10.1.3 Insect and disease assessment information shall be utilized in the CA. Where a CA is not required, the assessment information will be used to develop the GDP. Where new infestations are found, or for known infestations already sequenced through the SHS, they shall be addressed in the FHP.
- 10.1.4 Any infestation of Rank 1 agents and all data must be reported to Alberta.
- 10.1.5 Where dues relief is requested, mistletoe infected stands must be surveyed using an acceptable rating system (e.g., Hawksworth system).

# 10.2 WEED MANAGEMENT

#### **PURPOSE**

To minimize the impact of non-native, restricted, and noxious weeds, in the Green Area.

#### DISCUSSION

The invasion of restricted and noxious weeds in the forested area of Alberta negatively affects the integrity of the ecosystem. The invasive weeds alter natural processes and displace organisms that naturally occur in the area.

Under Alberta statutes, the occupant (or owner if there is no occupant) must destroy all restricted weeds, control all noxious weeds and prevent the spread or scattering of nuisance seeds.

### **GROUND RULES**

10.2.1 Forest operators shall follow Alberta's requirements (Directive 2001-06) for weed management in forestry operations. (see Appendix 3)

# **11.0 ROADS**

# 11.1 ROAD CLASSIFICATION

## **PURPOSE**

To define a road classification system that provides guidelines to all forest operators and potentially all resource users in the Ground Rule Zones.

## DISCUSSION

As roads are one of the most significant components of forest harvesting operations, forest operators along with Alberta shall co-ordinate and integrate road planning and construction plans with other resource operators. This classification system will provide consistent working guidelines to be used in planning and operations to facilitate integration. It is important to identify

not only construction schedules but closure and reclamation timelines as well. Long term planning of access roads is a significant tactic to address landscape access issues.

# **GROUND RULES**

- 11.1.1 The operator shall utilize the classification system described in Table 3 during planning and operations.
- 11.1.2 All roads, regardless of class, with a lifespan of greater than five years shall be built under the authority of a LOC.

**Table 3. Road Classification and Design** 

Road Description and Tenure	Planning Requirements	Layout	Design and Construction Descriptions Right of Way		Borrow Pits	Timber Salvage	Debris	Erosion Control
			Clearing Width	Road Surface Width	-			
Class I Primary Permanent All Weather 20+ Years	Identified in higher-order plans, i.e., long term access plans.  Phased planning approach shall be followed.  LOC required.  Detailed design plan (see "guidelines").	Centre line marked. Side ribbons required.	30-40 m  With Alberta approval, variable widths may be required for cut and fill situations	8 – 12 m	Location identified prior to construction (EFR) or as per submitted TFA.	As per TM Regulations and EFR under LOC.	Total disposal. Stripping and fine debris to be retained for erosion control by spreading on cuts and fills and any other critical area.	Progressive reclamation concurrent with construction. Cross drains and ditch blocks dictated by slope and soil conditions. Drainage water to be diverted off the ROW in as short a distance as possible.
Class II Secondary Permanent All Weather or Dry Weather 5 – 20 + years	Identified in higher-order plans, i.e., long-term access plans.  LOC required.  Detailed design plan: through route selection process a need for detail shall be assessed, i.e., need for cross-sectional profiles based on sensitive area identification.	Centre line marked. Side ribbons may be required for LOC roads and sensitive sites.	20 – 30 m	5 – 10 m	Location identified prior to construction (EFR) or as per submitted TFA.	As per TM Regulations and EFR under LOC.	Total disposal. Stripping and fine debris to be retained for erosion control by spreading on cuts and fills and any other critical area.	Progressive reclamation concurrent with construction. Cross drains and ditch blocks dictated by slope and soil conditions. Drainage water to be diverted off the ROW in as short a distance as possible.

**Table 3. Road Classification and Design (continued)** 

Road Description and Tenure	Planning Requirements	Layout	Design and Construction Descriptions Right of Way		Borrow Pits	Timber Salvage	Debris	Erosion Control
			Clearing Width	Road Surface				
Class III Tertiary Permanent Winter or Dry Weather Up to 20 Years	Phased planning approach must be followed if road is to be used for more than five years.  LOC Required if > than 5	Centre line marked. Side ribbons may be required for LOC roads and sensitive sites.	7 – 20 m	5-10 m	Location identified prior to construction (EFR) or as per submitted TFA.	As per TM Regulations and EFR under LOC.	Total disposal. Stripping and fine debris to be retained for erosion control by spreading on cuts and fills and any other critical area.	Progressive reclamation concurrent with construction. Cross drains and ditch blocks dictated by slope and soil conditions. Drainage water to be diverted off the ROW in as short a distance as possible.
Class IV Temporary Winter or Dry Conditions Up to two Years	Details to be addressed in development plans.  Approved under the cover of an AOP.	Centre line marked.  As-built inside harvest area road locations submitted annually through air photo updates  Harvest area access roads mapped.	7 - 20 m	5 – 10 m	Location identified prior to construction or as per submitted TFA.	As per FHP.	Partial disposal. Mechanical or manual cutting of slash and debris to reduce fire hazard to acceptable levels.	Progressive reclamation concurrent with construction. Cross drains and ditch blocks dictated by slope and soil conditions.  Drainage water to be diverted off the ROW in as short a distance as possible.

Table 3A - Road Classification for the Caribou Area

All other criteria from Table 3 apply to the roads in Table 3A

Road Description and	Season Of Operation	Clearing Width	Road Surface	Grade Description
Tenure				
Class 4F	Frozen Ground (some roads or sections thereof	Target = 10m, with variable allowance for	8 meters maximum	Target = no grade, recognizing some grade
Temporary – up to two	may be accessible during	terrain conditions, to a		(maximum 0.5meters)
years	dry periods	maximum of 20 meters		may be required on a site-
				specific basis depending
				on terrain conditions.
				Ground disturbance to be
				minimized.
Class 3D/F	Dry or Frozen Ground	Target $= 15m$ , with	Target 6meters, to a	Target $=$ grade to be
		variable allowance for	maximum of 8 meters for	minimized, recognizing
Up to 20 years		terrain conditions, to a	(one way traffic)	some grade (range 0 to
		maximum of 20 meters	Target 7 meters, to a	0.5 meters) may be used
LOC Required if > than 2 years.			maximum 8 meters (for	depending on site-specific
			two way traffic)	terrain conditions.
Class 2D/F	Dry or Frozen Ground	Target = $20m$ , with	8 meters	Target = no grade to $0.5$
		variable allowance for		meters, maximum 1
5 – 20 years		terrain conditions, to a		meter, depending on site
		maximum of 30 meters.		specific terrain
LOC Required				conditions.

# 11.2 ROAD PLANNING AND DESIGN

# **PURPOSE**

To plan the construction, maintenance, and reclamation of roads.

#### DISCUSSION

The impacts of permanent roads on the values associated with the forested landscape shall be recognized as long-term. It is therefore important that the initial placement of roads be carefully examined. Resource values shall be assessed during the process in order to best mitigate impacts or enhance benefits associated with those values.

Long term road network plans shall be developed in the FMP. All road construction, maintenance and reclamation shall be directed by strategies outlined in the FMP.

The submission of road plans will assist Alberta to facilitate the integration of access management among all resource users (e.g., oil and gas industry). Road plans shall forecast corridor development linking all compartments and other industrial developments.

Safety needs to be addressed throughout the road planning process.

### **GROUND RULES**

#### 11.2.1 Long-Term Roads (Class I, II, III)

#### **Road Planning**

11.2.1.1 Forest operators shall annually submit a road corridor plan and construction schedule in the GDP. Proposed variances from the FMP long-term corridor plan require Alberta's approval. The minimum scope of the road construction schedule shall be a five-year forecast with the content requirements being:

# Map showing:

- Existing forest operator roads by class including un-reclaimed non-LOC roads;
- Other existing roads if the digital information is available;
- Proposed forest operator corridors, including corridors approved in the FHP; and
- Access control points See section 11.5 Access Control.

#### 11.2.2 Phased Planning Process

# **Phase 1: Corridor Planning**

- 11.2.2.1 Forest operators with overlapping tenures shall consult each other to ensure consistency in their corridor planning.
- 11.2.2.2 Forest operators shall advise other known industrial operators of their road plans and strive to integrate road access with those operators.

- 11.2.2.11 Upon request by Alberta, the road centre-line, as built, in a format acceptable to Alberta, shall be submitted to Alberta by the forest operator within 90 days of construction.
- 11.2.3 Temporary Roads: Class III and Class IV (with lifespans up to five years from start of construction).
  - 11.2.3.1 These roads shall be built as per the approved AOP. Only roads with FHP approvals shall be included in the AOP submission. Upon request, the forest operator in a format, acceptable to Alberta, shall submit as-built road plans to Alberta.
  - 11.2.3.2 The forest company shall submit a table or report tracking the status of all their unreclaimed non LOC roads over two years old. These roads shall be reclaimed as soon as timber operations are complete or within five years of construction. This may be submitted as part of the Road Plan in the AOP or GDP by map or in a table.

# 11.3 ROAD CONSTRUCTION, MAINTENANCE AND RECLAMATION

#### **PURPOSE**

The roads shall be constructed, maintained and reclaimed in a timely manner to minimize environmental impacts.

#### **GROUND RULES**

#### 11.3.1 General

- 11.3.1.1 Existing access (e.g., seismic lines, trails, existing roads) shall be used as a priority wherever practical and feasible.
- 11.3.1.2 Road ROWs shall be cleared according to standards established in Table 3, road comments, and any additional conditions approved in the FHP.
- 11.3.1.3 Roads and landings shall be constructed to avoid:
  - a) Unstable soils, water source areas, springs and seepage areas.
  - b) Creating disturbed, compacted or bared soils that exceed the amount specified in section 9.3 Soils.

#### 11.3.2 Construction

- 11.3.2.1 Roads, skid trails and landings shall be placed in locations and constructed so that soil erosion, damage to streambeds and sedimentation of watercourses are minimized.
- 11.3.2.2 On those parts of the ROW not used for grade construction, disturbance to the duff and organic soil shall be minimized to reduce damage to the roots of bordering trees and to provide a protective soil cover.
- 11.3.2.3 With Alberta's approval, trees with root systems seriously damaged by road construction activities shall be removed from the edge of a road cut.

- 11.3.2.4 The fill required for road construction shall be taken from the ROW when feasible.
- 11.3.2.5 All borrow pits required off the ROW must be authorized by Alberta or an appropriate land use disposition before they are developed.
- 11.3.2.6 All sand and gravel pits off the ROW must be authorized under an appropriate disposition.
- 11.3.2.7 Removal of sand and gravel from within the channel or floodplain of any watercourse is prohibited.
- 11.3.2.8 Active long-term roads shall be properly maintained to reduce wheel or track ruts, and to minimize watercourse sedimentation from erosion and traffic during adverse weather.

#### 11.3.3 Erosion Control/Prevention

- 11.3.3.1 Erosion control shall be implemented as per Table 3.
- **11.3.3.2 Initial erosion control measures shall be concurrent with grade construction.** Preferably, no more than a two kilometre length of bared surface shall be developed between the time the sub-grade is constructed and the completion of erosion control activities.
- 11.3.3.3 Constructed roads require erosion control and stabilization of disturbed soils.
- 11.3.3.4 Ditches shall be constructed to the same gradient as the road and shall be deep enough to drain the sub-grade, unless limited by topography. Ditch backslopes shall have a regular profile from the top of the cut to the bottom with no hanging banks or vertical cuts.
- 11.3.3.5 Water from roads, ditches and bared soil surfaces shall not be permitted to drain directly into watercourses. Where vegetated buffers alone do not retard water and sediment movement effectively, appropriate obstructions (e.g., logs, rocks, mounds) or sediment control structures shall be installed to dissipate the flow of water and capture sediment prior to entering he watercourse.
- 11.3.3.6 Cross-drainage culverts and other drainage devices shall be installed as road sub-grade construction progresses. Cross-drainage structures shall:
  - a) Reduce water movement along ditches.
  - b) Divert water from the ROW into the surrounding vegetation directly as possible.
  - c) Provide cross movement for water from seeps and springs.
  - d) Be installed with adequate spillways or downspouts where they drain onto unstable or bare soil.
- 11.3.3.7 Re-vegetation shall be completed concurrent with operations or as soon as soil conditions permit during the following growing period. Existing ditch vegetation shall be protected during road maintenance wherever possible and re-established where necessary.

11.3.3.8 A portion of the debris from clearing, and strippings from road and landing construction shall be retained and used for re-vegetation and erosion control on disturbed areas.

#### 11.3.4 Reclamation

- 11.3.4.1 Roads not under LOC that are no longer required shall be reclaimed, have crossings removed, and their condition monitored until they are considered satisfactorily stabilized.
- 11.3.4.2 Certified weed free seed shall be used when seeding is used for reclamation.
- 11.3.4.3 Roads under LOC that are no longer required shall be reclaimed, and require a Letter of Clearance.
- 11.3.4.4 All borrow and gravel pits no longer required must be reclaimed (recontoured to stable slopes and re-vegetated) and require a Reclamation Certificate unless approval has been given to allow water to fill the pit for wildlife or wildfire purposes.

### **Seasonal Reclamation**

- 11.3.4.5 Certain roads that are not used continuously throughout the year may require intermediate erosion control measures such as:
  - a) Shallow surface cross ditches based on slope and soil type
  - b) Re-established drainage
  - c) Slope Stabilization
  - d) Rut-free driving surface establishment
  - e) Access control measures

### **Partial Reclamation**

- 11.3.4.6 Roads that are not immediately required but necessary for future operations (<5 years) shall be reclaimed to the following standards unless otherwise approved in the AOP.
  - a) Watercourse crossing and drainage structures that have a high risk of erosion or failure are removed, and stream banks and approaches reclaimed.
  - b) All potentially erodable slopes are stabilized through rollback, seeded to approved vegetation species, and cross-ditched to disperse runoff and suspended sediment into undisturbed areas.
  - c) Access closure structures are installed where required.

### **Total Reclamation**

- 11.3.4.7 Roads and associated bared areas that are no longer required, shall be permanently reclaimed by completing all of the following:
  - a) Decompacting, scarifying and returning them to an acceptable landform;
  - b) Removing all watercourse crossing and drainage structures and reclaiming stream banks and approaches;
  - c) Cross-ditching, rolling back topsoil (including slash and logging debris) and re-vegetating erodable bared surface areas;

- d) Reforesting disturbed areas inside harvest areas and where mutually agreed to, outside of the harvest area.
- e) Establishing access closures where required.
- f) Where agreed to by Alberta, the company may leave ATV access for Silviculture purposes. Rollback shall be done on approaches to all watercourses.

## 11.4 WATERCOURSE CROSSINGS

### **PURPOSE**

To provide guidance so that crossings are constructed, maintained and reclaimed in a manner that ensures negative environmental impacts are minimized to protect fish and fish habitat.

#### DISCUSSION

It is important to implement watercourse crossings of acceptable standards to meet the needs of all users. Of primary importance is protection of the aquatic environment. It is intended that water quality, fish passage, bank stability and aquatic fauna habitat are not compromised during watercourse crossing construction, maintenance and reclamation.

The planning of watercourse crossings must consider tenure, user integration, timing constraints, existing plans and assessments, and pertinent policy and legislation. Watercourse crossings shall be designed, installed, maintained and deactivated in accordance with all applicable policy and legislation. See Section 7.6.3 for additional information on the implications of the Federal Fisheries Act.

#### **GROUND RULES**

11.4.1 Unless approved by Alberta, the company shall only construct the crossings as described in Table 4.

**Table 4 – Acceptable Crossing Structures** 

Stream Classification	Acceptable Structure	
	Non-Frozen	Frozen
Ephemeral	Log Fill	Log Fill
	Culvert	Snow Fill
	Bridge	Culvert
		Bridge
Intermittent	* Log Fill	Log Fill
	Culvert	Snow Fill
	Bridge	Culvert
		Bridge
Transitional Small Permanent	Culvert	Log Fill
	Bridge	Snow Fill
		Culvert
		Bridge
Small Permanent	Culvert	Snow Fill
	Bridge	Culvert
	-	Bridge
Large Permanent	Bridge	Bridge
		Ĭ

- \*Flow is not impeded.
- Unless previously identified in the AOP, notification of crossing type to SRD is required on the first operations report after installation,

- 11.4.2 Intermittent and higher-order streams shall be classified in the FHP.
- 11.4.3 Proposed watercourse crossing structures and locations shall be identified in the FHP.
- 11.4.4 Unless otherwise approved, watercourse crossings shall:
  - a) Minimize erosion and sedimentation;
  - b) Have stable approaches;
  - c) Be at right angles to the watercourse;
  - d) Be at locations where the channels are well defined, unobstructed and straight;
  - e) Be at a narrow point along the watercourse;
  - f) Allow room for direct gentle approaches;
  - g) Have no direct ditch drainage;
  - h) Shall have erosion control structures during construction.
- 11.4.5 Watercourse crossings shall accommodate peak stream flows as measured using the at the following levels:
  - a) Long-term roads (Class I III) shall be designed for a minimum of 1: 50 year flood levels; and
  - Temporary roads (Class IV) shall be designed for a minimum of 1:25 year flood levels with the exception of temporary winter crossings that are removed before break-up.
- 11.4.6 On approaches to watercourse crossings, the organic soil layer and lesser vegetation shall not be stripped from portions of the ROW not needed for the road grade.
- 11.4.7 Any in-stream activities shall be scheduled to avoid migration, spawning and incubation periods of migratory or resident fish species (restricted activity periods). Mitigative measures approved by Alberta may allow for deviations from the instream timing constraints.
- 11.4.8 Upstream fish passage for migratory or resident species must be maintained at all watercourse crossings on fish-bearing waterbodies.
- 11.4.9 The flow of the watercourse must be maintained at all times when carrying out instream activities, unless otherwise approved under the Water Act.
- 11.4.10 Measures must be implemented to minimize the duration and amount of disturbance of the bed and banks of the watercourse or waterbody. Where damage to the bed and banks of a watercourse occur, appropriate measures to restore the bed and banks must be undertaken.
- 11.4.11 During timber operations measures must be implemented to prevent the deposition of soil, logging debris or other deleterious substances and materials that are toxic, or an immediate threat to fish and other aquatic organisms into any watercourse. Any such substances or materials unavoidably deposited in a watercourse must be removed immediately and reported to Alberta.
- 11.4.12 Measures must be implemented to prevent the transfer of biota that are not indigenous to the environment at the watercourse-crossing site.
- 11.4.13 Stream crossings shall be kept free of accumulated debris. Culverts plugged with ice shall be reopened to prevent flooding during spring thaw.

- 11.4.14 Interim erosion control measures (e.g., silt fences, matting, gravel check dams) must be implemented and maintained until permanent vegetation and erosion control measures are established where necessary.
- 11.4.15 Stream crossings that fail shall be reclaimed or replaced (if necessary) with more appropriate crossing structures as soon as possible.
- 11.4.16 Bridge abutments shall not constrict the normal stream channel. Where stream banks must be built up to construct a bridge abutment, soil shall be brought in and deposited from the end of the grade no equipment shall enter the stream channel. Bridge spans must extend beyond stream banks and abutment walls.
- 11.4.17 The use of bridges is preferred on fish-bearing streams; however, steel culverts may be permitted where they will not restrict upstream passage of fish.
- 11.4.18 Culverts for all classes of streams must be designed properly sized and installed to prevent erosion at both the inflow and outflow ends of the structure. Culverts shall be of sufficient length beyond the fill with the overburden properly backsloped and stabilized to prevent sediment from entering the watercourse, and the ends of the culvert open at all times. Any culvert that becomes a hanging culvert must be correctly re-installed as soon as possible. (see table 4)
- 11.4.19 Properly constructed logfills (see 11.4.21 below) on temporary roads may be used as per table 4. As soon as the temporary road is abandoned, logfills shall be removed so that no soil is allowed into the water channel. Logfills installed during frozen periods shall be removed before the spring thaw. A bottom layer of logs may be left in place when removing the logfill to provide for summer crossing of ephemeral watercourses.
- **11.4.20** Crossing intermittent or ephemeral watercourses within harvest areas shall be avoided when possible. When the crossings are necessary, they shall be constructed at specified locations using appropriate watercourse crossing structures.
- 11.4.21 A properly constructed logfill has all of the following:
  - a) Enough logs to adequately fill an ephemeral draw or watercourse channel so that when the logs are removed there is little or no damage to the banks or channel bottom:
  - b) At least 1.5 m longer than the grade fill at each end and all limbs removed with removal of the crossing;
  - c) Logs covered by a layer of suitable material that separates the soil from the logs, which shall permit total removal of the soil cap;
  - d) Provisions have been made to allow for easy removal, that do not disturb the banks or watercourse.
- 11.4.22 In fish-bearing watercourses, any negative impacts on the stability and fish habitat values of stream banks must be minimized. Any damage to streambanks and the corrective measures taken by the company shall be reported to Alberta within 7 days of the occurrence.
- 11.4.23 A native timber bridge may be used on watercourses as per table 4 provided that all of these requirements are met:
  - a) Bridge abutments do not restrict stream channel;

- b) A brow log is installed on both sides of the bridge deck to prevent soil from entering the stream;
- c) No equipment enters the stream channel;
- d) Timber of suitable size and strength is available for construction;
- e) The span extends beyond stream bank and abutment walls;
- f) A separation layer is used between soil cap and timber;
- g) The soil cap and separation layer is removed as soon as harvest, hauling and initial silviculture is complete;
- h) The remainder of the structure is removed as soon as harvest and hauling operations are completed unless a proposal to leave crossing structures in place after hauling is approved by Alberta and an acceptable monitoring program is in place.
- 11.4.24 Snow-fills may be used on watercourses as per table 4 during frozen conditions provided that all of the following requirements are met:
  - a) Sufficient snow exists to fill creek channel;
  - b) Any soil cap installed over the snow is removed prior to break-up;
  - c) Measures are in place to prevent soil or other debris from entering stream channel or ice surface;
  - d) Suitable measures are taken during deactivation to ensure flow is not impeded.
- 11.4.25 Ice bridges may be used during frozen conditions as per table 4 provided that all of the following requirements are met:
  - a) No capping material is used on the bridge;
  - b) Winter stream flows are not impeded;
  - Approaches of snow and ice constructed of sufficient thickness to protect the stream bank;
  - d) Appropriate ice thickness exists to bear necessary load requirements;
  - e) No alterations to streambed or bank are required;
  - f) They are not on that portion of the Athabasca River between the East boundary of Twp 60-Rge 17-W5 and the North boundary of Twp 64-Rge 3-W5.
- 11.4.26 Each operator shall establish a monitoring program acceptable to Alberta, for their watercourse crossings. Documentation as to current condition, repair requirements, or removal dates of the crossing structures must be maintained and made available to Alberta upon request.
- 11.4.27 Watercourse crossings that are no longer required shall be reclaimed and inspected following reclamation to verify that the crossing has been satisfactorily stabilized and suitable measures to minimize the risk of erosion have been implemented. Suitable measures include:
  - b) Removing all watercourse crossing and drainage structures and reclaiming stream banks and approaches;
  - c) Cross-ditching approaches, rolling back topsoil (including slash and logging debris) and within one year re-vegetating erodible bared surface areas with vegetation capable of maintaining bank stability, eg. this may include the use of sedges and willow cuttings

## 11.5 ACCESS CONTROL

#### **PURPOSE**

To manage existing and proposed surface access recognizing key resource values.

#### DISCUSSION

The impacts of roads on resource values may require mitigation through access control measures. Wildlife, sensitive areas (i.e., historical sites, soils), protection of road quality and safety are reasons for implementing access control. A number of strategies and tactics are available for controlling or restricting access.

Access control measures for long-term roads shall be identified through the submission and review of the phased planning process. For temporary roads, the CA or GDP, and FHP shall be the mechanisms used in identifying access control requirements.

The following list of access control methods identifies a number of options that may be implemented:

- Physical Barriers (e.g., gates; barricades, pilings)
- Road Condition (e.g., berms, ditches, road standard, roll-back, no snow removal)
- Regulatory (e.g., sanctuaries, timing restrictions, signage)

#### GROUND RULES

- 11.5.1 Where access control has been identified as an objective in strategic land use plans, Alberta shall consult with the forest operator to determine an access control strategy. In the event that a strategic land use plan has not been developed, the FHP shall describe specific access control measures identified in the GDP or FMP (see section 3.4).
- 11.5.2 In designated areas, Alberta may direct forest operators to restrict road access during specified periods, implemented in accordance with Alberta policy.

  Restricted access issues shall be dealt with differently depending on whether the road is new access or is existing access. All closures of existing access must be submitted to the Minister or his authorized delegate for approval whereas new access shall have the terms defined in the approval of the disposition.

## 11.6 CAMPS AND FACILITIES

#### **PURPOSE**

To give guidance to forest operators so that the planning, construction, maintenance and reclamation of camps and miscellaneous facilities is done in a manner that minimizes negative impacts on the forest environment.

#### DISCUSSION

Camps and other facilities are often a necessary part of operations in remote areas. Forest operators require that such facilities operate in an efficient and cost-effective manner and are implemented without compromising the integrity of the environment.

Some of the best practices for camps and facilities include:

- Place sites out of visual and auditory range from mineral licks and key wildlife areas or use a default of one kilometre;
- Safe camp locations are a priority. Therefore, an evaluation of all potential risks shall be conducted prior to selecting a final camp location;
- Camps and fuel storage sites shall be identified in the annual fire control plan when proposed locations are known;
- Camps shall be kept clean. Proper mechanisms for the disposal of hazardous and nonhazardous waste shall be implemented.
- Temporary fuel storage sites shall not be located within 100 m of any flowing watercourse.
- Camp food and garbage storage shall minimize the potential for problems with wildlife. Recommend following the Bear Smart guidelines for specific mitigation relating to bears. Problems with wildlife shall be dealt with in consultation with Alberta.

#### **GROUND RULES**

- 11.6.1 Any facility or camp that shall be in place for more than twelve consecutive months requires an appropriate disposition under the Public Lands Act. Temporary field authorities (TFAs) are required for camps to be in place less than twelve consecutive months.
- 11.6.2 Any facility or camp must adhere to all provincial regulations related to the camp (ie. Public Health Act *Work Camp Regulation*.).
- 11.6.3 Where feasible, forest operators shall establish temporary camps and/or other facilities within either new harvest areas or existing clearings (ie. Gravel and borrow pits).

## 12.0 REPORTING

#### **PURPOSE**

To ensure that timber operation activities are reported to Alberta in order to maintain an accurate and current database across the Province.

#### DISCUSSION

Silviculture and harvest operations reporting and monitoring is necessary to ensure legislated requirements are met in all treatment areas. Ground rules governing operations reporting are required to ensure consistency among forest operators. The intent of activity reporting is to communicate that a given activity has occurred, where it occurred and when it occurred. This information shall also be used for annual and stewardship reports and shall be RFP validated as per Appendix 1.

#### **GROUND RULES**

### SILVICULTURE AND HARVEST ACTIVITY REPORTING

- 12.0.1 Forest operators who conduct silviculture work on their disposition shall report the details of all work completed in the previous year annually into ARIS no later than May 15. The required information is outlined in the ARIS Industry Operations Manual. Information shall be submitted in accordance with all requirements of the manual and associated policy directives.
- 12.0.2 Alberta may require additional reporting for forest management activities such as thinning, herbicide, pesticide spraying, or fertilization. Alberta shall consult with the company on the appropriate format of such reports. Reporting of herbicide projects are as per Alberta requirements.
- 12.0.3 Reports based on the 2006-04 directive shall be submitted to Alberta once per month or at agreed to intervals. As built harvest area maps shall be submitted as per section 3.3.

# <u>Appendix 1 - Role of Regulated Forestry Professionals (RFP)</u> in Forest Management

The Alberta Government is committed to sustainable management of forests on public land to provide benefits and opportunities for Albertans. Alberta relies on the professional integrity of RFPs to enhance the effectiveness of forest resource management planning, implementation and harvest activity, while recognizing the interdisciplinary nature of forest management planning.

Alberta requires a RFP to submit the components of forest management plans; annual operating plans and harvest activity reporting, as identified in this appendix, for approval.

## 1.0 Validation by a RFP

RFPs shall validate their submitted work by one of the following methods:

- i. Signing a plan using their professional title and registration number.
- ii. Stamping and signing plans using the seal provided by a College.
- iii. Using other mechanisms approved by Alberta.

#### 1.1 Significance of RFP Validation

RFP validation provides assurance to Alberta that work is accurate and has been prepared with due diligence. Government RFPs shall review validated work by conducting a reasonable assessment for accuracy and shall take appropriate corrective actions where validated work is not accurate.

The documentation required to demonstrate due diligence is viewed as a significant source for validating accuracy. Alberta will not accept inadequate documentation and may refer such occurrences to the Complaints Director of the appropriate College.

#### 1.2 Approval of Validated Work

Alberta's approval does not transfer the accountability for the plan or its implementation from the Organization or the submitting RFP to Alberta or its staff. Approval of validated work shall be addressed as described below.

## 1.2.1 Appraisal

Work with far-reaching and significant potential effect if inaccurate (such as but not limited to timber supply analysis, GDP). Validation of this type of work demonstrates confidence the work is accurate; however, due to its potential significance, it is both necessary and important to examine the work carefully. Approval shall be granted after the work has been reviewed by appropriate RFPs to assess accuracy. The timeline for this shall be established by Alberta and will vary depending on the nature of the validated work. Those preparing work for appraisal are advised to communicate with the reviewing government RFPs regularly and effectively to minimize confusion over the standards expected of the work.

## 1.2.2 Acceptance

Work with a more limited potential effect (such as, but not limited to silviculture reports, operations inspections). The work is considered approved on the date Alberta acknowledges receipt of the work. Alberta shall notify the organization by acknowledging receipt within five working days of submission. The notification date will be documented by Alberta as the start date for FHP approval. Alberta shall periodically check the work and supporting documentation to verify its accuracy.

#### 2.0 Work Validated by a RFP

All entities that conduct timber harvesting or silvicultural activities on public land, except those harvesting less than 30,000 m<sup>3</sup> annually from public land, must validate the items described below (the list of work to be validated may be amended from time to time by Alberta to adapt to change).

#### 2.1 Forest Management Plans

The entire forest management plan shall be approved through an appraisal and must be validated by the senior RFP responsible for its preparation. A RFP validated checklist describing the extent of compliance with applicable standards for each component shall be included with each submission:

The following components must be validated by the RFP most directly responsible for their preparation:

- i. Yield projections and all associated data and analyses for appraisal
- ii. Vegetation inventory data for appraisal
- iii. Landbase description (analysis and report) for appraisal
- iv. Silviculture strategies for appraisal
- v. Forecasting (timber supply analysis) for appraisal
- vi. Harvest planning (spatial harvest sequence) for appraisal
- vii. Monitoring reports annual for acceptance; stewardship for appraisal

#### 2.2 Annual Operating Plans<sup>1</sup>

The minimum validation requirements are as follows:

- i. General Development Plan for appraisal
- ii. Compartment Assessments for appraisal
- iii. Final Harvest Plan for acceptance
- iv. Road Plan and Fire Control Plan for acceptance
- v. Reforestation Program for acceptance<sup>2</sup>

#### 2.3 Harvesting and Reforestation Activities

Accurate and timely submission of timber production and sales information is important and must be validated. The activities related to reporting timber production and sales must be approved by the senior RFP responsible for the submission.

The following components of timber production and sales must be validated by the RFP directly responsible for their preparation:

- i. Scaling populations (TM262) for appraisal
- ii. Timber production audits
- iii. Letters of Understanding for appraisal
- iv. Statutory Declarations of production for appraisal
- v. Harvest tenure standings for acceptance
- vi. Timber production reporting for appraisal
- vii. Silviculture information regeneration surveys, ARIS submissions and silviculture operations reports, regeneration strata balance/swap/trade summaries for acceptance
- viii. Field operations inspection reports for acceptance
- ix. Herbicide reports for acceptance

<sup>1</sup> AOPs are approved subject to a review by Alberta. Where a compartment assessment has been completed the CA, FHP and AOP shall be appraised by Alberta.

71

<sup>&</sup>lt;sup>2</sup> Where thinning plans, herbicide plans, and reforestation prescriptions vary from FMP silviculture strategies the silviculture program shall be appraised by Alberta.

# **Appendix 2 - Debris Disposal Policy**

BRANCH: WILDFIRE MANAGEMENT

SECTION: WILDFIRE PREVENTION

MARCH 15, 2010

#### DEBRIS MANAGEMENT STANDARDS FOR TIMBER HARVEST OPERATIONS

#### 1. AUTHORITY

o Alberta Sustainable Resource Development (SRD)

## 2. PURPOSE

• To provide standards for debris management in timber harvesting operations in compliance with the *Forest and Prairie Protection Act* (FPPA) and the *Forests Act*. Compliance will reduce the threat of wildfire to communities and other values within the Forest Protection Area.

### 3. POLICY

- o The FPPA defines debris management standards for debris produced from timber harvest operations. Timber and reforestation activities must comply with the FPPA and the *Forests Act*. The standards will be enforced.
- The Debris Management Standards for Timber Harvest Operations policy is effective March 1, 2010 and may be revised. In addition to the management of debris through disposal, this policy also applies to debris retained for reforestation, wildlife habitat or other landscape management objectives.

# 4. <u>APPLICATION AND IMPLEMENTATION OF THE DEBRIS MANAGEMENT STANDARDS</u>

• Debris management strategies must be linked to landscape objectives and must not conflict with the FPPA. The loss of productive land base resulting from timber harvest operations (debris piles, roads, landings) within the harvest area must not exceed the specifications outlined in applicable Operating Ground Rules. (As per the Timber Management Regulations of the *Forests Act*.)

## A. Level II Mountain Pine Beetle Control Debris Management Standards

The standards specified under sections B, C, or D and the FPPA apply.

## **B. FireSmart Debris Management Standards**

During harvest operations, there is a need to manage debris to minimize the risk of wildfire to communities or other values at risk. In order to minimize this risk, the following standards shall be applied:

I. Within the FireSmart Community Zone (Generally a 10 kilometre buffer of the community's development centre.), debris management strategies, for any purpose, must not include the retention of debris piles for reforestation, wildlife habitat or other landscape management objectives.

II. Outside of the FireSmart Community Zone, debris pile retention for reforestation, wildlife habitat or other landscape management objectives may be considered an acceptable debris management strategy. Retention is subject to SRD Forestry Program Manager approval through the Annual Operating Plan and in accordance with the standards described herein.

## C. Wildlife Habitat and Biodiversity Debris Management Standards

Debris piles that are retained in the harvest area outside the FireSmart Community Zone for wildlife habitat or landscape biodiversity objectives must adhere to the following guidelines:

- I. If the strategy involves random scattered piles throughout the harvest area, the following standards apply:
  - Height of piles must not exceed 2 metres
  - Base diameter of piles must be no greater than 3 metres
  - Distance between piles must be no less than 25 metres
  - Distance from block edge must be no less than 25 metres
- II. If the strategy involves random scattered piles made up of chip residue from chipping operations throughout the harvest area, the following apply:
  - Height of piles must not exceed 2 metres
  - Base diameter of piles must be no greater than 3 metres
  - Distance between piles must be no less than 15 metres
  - Distance from block edge must be no less than 25 metres
- III. If the strategy involves piling of debris at roadside, piles must meet the following standards:
  - Piles can only be left along roads scheduled for reclamation and abandonment following the completion of reforestation (i.e. scarification, planting)
  - Piles must be compacted to a maximum of 2 metres in height, 3 metres in width, 12 metres in length and perpendicular to the road
  - A group of piles may consist of a maximum of 5 piles with a spacing of 6 metres of slash free area between each pile within the group
  - Pile groups must be separated by a 50 metre slash free spacing

## D. Reforestation Debris Management Standards

Debris piles or windrows created from reforestation operations must adhere to the following specifications:

- I. If the strategy results in debris piles, the following standards apply:
  - Height of piles must not exceed 2 metres
  - Base diameter of piles must be no greater than 3 metres
  - Distance between piles must be no less than 25 metres
  - Distance from block edge must be no less than 25 metres
- II. If the strategy results in windrows (large logs, humus, and duff), the following standards apply:
  - Windrows must not be greater than 2 metres in height
  - Windrows must not be greater than 3 metres in width

- Windrows must not exceed an average of 75 metres in length and must have slash free spacing of 8 metres
- Distance from block edge must be no less than 25 metres

## E. Enforcement / Approval

SRD will serve as the "one window" for industry contact and approval and will complete field inspections as required.

Debris piles to be disposed of must be in conjunction with the terms of these standards and the two year timeline set out in the FPPA. SRD will issue an "Order to Reduce or Remove a Fire Hazard" when debris piles have not been properly disposed of in accordance with this Policy and the Annual Operating Plan approved by the department.

Forest Industry may apply to SRD for a one-year extension where drought conditions have prevented them from completing disposal through burning operations. The SRD Forestry Program Manager must approve the extension.

Where debris disposal by burning is the strategy, Industry must report all burning locations to SRD one month before the start of the fire season.

## F. Review Process

Research will be carried out by FPInnovations to assess the threat of wildfire associated with debris resulting from timber harvest operations. If findings indicate that standards within this policy directive are not sufficient to support wildfIre hazard reduction, the standards and policy will be modified.

### G. Cross Reference

Forest and Prairie Protection Act Forest and Prairie Protection Regulations, Part I and Part II

## H. Contact

Hugh Boyd, Director Wildfire Prevention Section 780-427-7811

700 127 7011	
DATE:	APPROVED BY:
	Bruce Mayer, Executive Director, Wildfire Management
	Branch

# **Appendix 3 - Directive for Weed Management.**

2001-06

## **Directive No.**

<b>Subject</b> Weed Management in Forestry C	Operations
----------------------------------------------	------------

## Purpose

To implement effective weed management programs administered by holders of *Forests Act* dispositions engaged in forestry operations. This policy applies only to *Forests Act* dispositions.

## **Policy**

Section 60 of the *Public Lands Act* sets out a disposition holder's responsibility with respect to noxious and restricted weeds on dispositions issued under that Act. Similarly, Section 31 of the *Weed Control Act* requires that the occupant (or if the land is unoccupied, the owner) of land destroy all restricted weeds, control all noxious weeds and prevent the spread or scattering of nuisance weeds.

The weed control duties on holders of dispositions issued pursuant to the *Public Lands Act* are reasonably clear and would apply to such dispositions that are issued in relation to forestry operations (e.g. camps, roads, processing sites and other associated land uses). It is, however, not entirely certain as to how the courts would interpret and apply the definition of "occupant" under the *Weed Control Act* in respect of timber dispositions issued under the *Forests Act*.

In terms of forestry operations, the vast majority of weed management situations should fall under either the *Public Lands Act* or the *Weed Control Act*. This Directive attempts to address weed management, in a forest operations context, where neither of these two Acts apply.

The Crown's goal is to address weed management issues on a landscape level, as opposed to on a disposition-by-disposition level. To accomplish this, a two-step approach will be taken. Firstly, the disposition document and annual operating plans (AOP) will be used to describe the disposition holder's obligations with respect to weed management activities. Secondly, the Land and Forest Service (LFS) (and ideally, municipalities) will establish landscape level, co-operative weed management groups, with a mandate to developing a single management plan for all stakeholders involved.

Invasive weeds can alter the ecosystem's natural processes and displace native, threatened, and endangered vegetation and habitat. For these reasons, forest companies are expected to assist in managing weeds in the forested area of Alberta.

## **Procedure** Amendment of Annual Operating Plans and Dispositions

In order to address situations that fall outside the requirements of either the *Public Lands Act* or the *Weed Control Act* all AOPs prepared and submitted for timber dispositions are to include the following condition. Additionally, this statement is to be incorporated into the disposition itself upon issuance or renewal.

"{Disposition holder} shall, with respect to the land contained in this timber disposition, prevent the establishment of and control all noxious and restricted weeds to which the Weed Control Act applies, in a manner acceptable to the Minister."

The Minister will consider the "Recommended Standards of Good Practice for Prevention", described in the <u>Guidelines</u> section to be the minimum level of performance for all disposition holders. Where a disposition holder or weed management group (as described below) prepares a plan outlining weed management, the commitments in that plan will become the standards to which the disposition holder or parties to the group will be expected to meet. The Regional Director will approve this plan, where appropriate.

#### **Co-operative Weed Management Groups**

The LFS will establish co-operative weed management groups where willing participants are identified. The specific purpose of the groups will depend on the level of current involvement the individual participants have in weed management. Where participants are currently managing weeds, the purpose of the group may be to review individual existing weed management plans to identify opportunities for co-operative management. Where participants are not currently involved in weed management the purpose of the group may be to develop a single weed management plan for all group participants, or to assist individuals in the development of individual plans if desired.

The role and degree of involvement of LFS staff on these groups will depend on the make-up and desires of each individual group. Typically, the LFS will convene and co-ordinate weed management group meetings, in addition to other roles defined by the group. Forest Management Division staff will work with Forest Area staff to develop provincially consistent Terms of Reference for each group, and provide technical expertise and support where possible. Each group will select its own chairperson and define the roles for each member.

Weed management plans should address inventory, control, education, and prevention. Once a co-operative or individual weed management plan is agreed to, that plan will be implemented through the individual's AOP. The results of this implementation will be used as the benchmark to which the Minister's satisfaction for weed control and prevention is measured (i.e. vis-à-vis the AOP clause described above).

### **Guidelines**

To assist in determining whether a disposition holder's weed management activities are acceptable to the Minister, the following guidelines describe the four essential aspects of weed management: goals, prevention, inventory and control. All of these should be considered when developing weed management activities and plans.

## A. Goals

The goals should be specific to noxious and restricted weed prevention, inventory and control. They can be short-term and long-term, as is the nature of weed management.

## B. Recommended Good Standards of Practice for Prevention

### 1. Limit Soil Disturbances

To limit the establishment of weed infestations, prevent unnecessary soil disturbances wherever possible.

#### 2. Clean Equipment

Practice due diligence by ensuring that all equipment and vehicles are free of weed seeds and plant parts before arriving on a job site. All agricultural implements or any equipment knowingly exposed to weeds are to be pressure washed prior to use in forested areas.

#### 3. The Use of Straw Bales for Erosion Control

The use of straw bales for erosion control is discouraged in the Green Area. Unlike hay, it is very difficult to determine if the straw bales are free of weed seeds. Therefore, certified "weed free" hay bales acquired from producers with a "Certificate of Inspection" should be used for erosion control.

**4.** Use Certified "Weed Free" Seed for Re-vegetation of Disturbed Sites Canada #1 Seed, approved under the *Canada Seed Act*, <u>may not be</u> weed free. To ensure a seed mix is virtually weed free, a purchaser can request a "Certificate of Seed Analysis." To get a more detailed "Certificate of Seed Analysis", the purchaser can request a larger seed sample analyzed, rather than the typical 25g sample to improve the confidence of the analysis. Alternatively, one can start with pure seed and then prepare the seed mix manually.

#### 5. Rapid Response to Weed Infestations

Because a single plant and small infestations are easier to control than large infestations, it is important to manage weeds proactively. To do this effectively, industry and LFS field staff should be trained in the identification of restricted and noxious weeds, and the importance of destroying individual weed plants and reporting new infestations.

## C. Inventory

A weed management program is most effective with an accurate account of existing weed infestations. Inventorying is most effective during the months of June through September, when most plants are in bloom and are the most easily recognized. "Noxious" and "Restricted" weed species to be surveyed are listed in the *Weed Designation Regulation* (138/80). Additionally, the *Weed Control Act* provides municipalities with the authority to designate other species of local concern as

restricted or noxious. For this reason weed surveyors should obtain a list of restricted and noxious weeds from the municipal district(s) within which they are surveying.

## D. Prioritizing Areas for Control Measures

As some areas within which weeds are managed consist of a large land base, control throughout the entire area is not feasible. Specific areas should be targeted each year, based on priorities. When prioritizing areas for control treatments, many factors must be considered to deliver the most effective and efficient control program. The following example criteria are not ranked in order of importance, with exception of *Restricted and Noxious*:

## 1. Restricted vs. Noxious

Target restricted weed infestations over noxious weed infestations. Control of restricted weeds should be implemented immediately following their discovery.

## 2. Location of Infestation

Target infestations in highly traveled areas over those in isolated areas, thereby limiting the threat of seeds or plant parts being Tran located.

### 3. Size of Infestation

Target small infestations before large ones, as it is easier to gain control of small infestations. This also applies to outlying pockets of larger infestations, which should be controlled prior to tackling the larger infestation. When dealing with a large infestation, a "contain and control" strategy (targeting outlying pockets, and/or the perimeter of the infestations) is an excellent option when resources are not available to control an entire infestation.

## 4. Weed Species

To prevent their establishment, target weed species that are less abundant on a regional basis. When controlling infestations, target the weed species with the greatest ecological impacts. In many situations this may be difficult to quantify, although generally speaking it can be done. For instance, a weed infestation encroaching on a habitat of an endangered plant species would have a higher priority than an infestation among common or non-native vegetation.

# 5. Co-operative Control Opportunities

Co-operative control is the most effective and efficient method to control weed infestations that span multiple dispositions or border of responsibility. Unless one is adopting a "contain and control" strategy, generally it is not a good idea to control only part of an infestation.

## E. Control Options

When selecting a control method, it is important to note that different species respond differently to each method. The most efficient programs will have an integrated control plan that includes both prevention and one or more of the

following control methods:

- Mowing / Cutting Effective for perennial weeds. Careful monitoring and proper timing are necessary for this to be a viable option. If a site is mowed over several years, well-developed root systems can eventually be depleted. Weeds should not be mowed once seed set has occurred, as this will aid in spreading seed.
- ♦ Hand Pulling Effective for annual or biennial weeds, especially when dealing with small infestations or individual plants. Hand pulling may have to be done annually (before seed set) for several years, as dormant seeds in the soil may continue to germinate. If any weeds are pulled when in flower, they must be bagged and burned, as they will set seed if they are left on the ground.
- ♦ Herbicide Application Very effective but will not guarantee 100% control. Sites may have to be revisited again the next year for follow-up treatments. Several herbicides are effective for each weed species. Chemical selection should be determined by site, weed species, existing desirable vegetation, and whether or not a residual effect is wanted. Assistance with selecting a herbicide and application rate can be obtained through a Municipal District, County Agricultural Fieldman, or Certified Pesticide Applicator.
- Biological Control This method of control is the introduction of insects or diseases that attack or infect a specific weed species. Biological control agents can be difficult to obtain, and in some cases they are in the testing phase to determine effectiveness. Information regarding the biological control of weeds can be obtained through the Alberta Research Council in Vegreville, Alberta.

## **Authorities**

<u>Weed Control Act</u> - provincial legislation describing weed control and management requirements.

<u>Weed Designation Regulation</u> - lists weed species designated as restricted, noxious and nuisance in Alberta.

<u>Forests Act</u> - describes the requirements with respect to forest allocation.

<u>Cross -</u>	<b>♦</b> FPD Policy 16.0 - <u>Restricted and Noxious Weed Management</u>	
Reference	<u>Jurisdiction</u>	
	♦ Land and Forest Service "Forest Management Herbicide Reference	
	Manual"	
	Doug Sklar 422-4590	
Contacts	Hideji Ono 422-8801	
Approved		

# Appendix 4 - GLOSSARY

Appendix 1 - Role of	The Department of Sustainable Resource Development, including the Public Lands and Forests
Registered Forest	Division, Fish and Wildlife Division, and Forest Protection Division or as amended from time
Practitioner in Forest	to time.
ManagementAlberta	to time.
Alberta Vegetation	An inventory of vegetation and forest stands including non-vegetated areas.
Inventory (AVI)	7 in inventory of vegetation and forest stands including non-vegetated areas.
Analysis	A detailed examination of a body of data, a series of decisions, or the implications of one or
•	more policies, and a determination of what this examination reveals about the nature, function
	and/or relationships in effect.
Annual allowable cut	The volume of timber that can be harvested under sustained-yield management in any one year,
(AAC)	as stipulated in the pertinent approved forest management plan. In Alberta it is the quadrant cut
	divided by the number of years in that quadrant, usually five.
Annual Operating Plan	A plan prepared and submitted by the forest operator each year, which provides the
(AOP)	authorization to harvest. An AOP is a requirement of the Timber Management Regulation. (See
	section B 1.4)
Approval	Issued by Alberta. Approval Decision is prepared outlining significant items considered in plan
	approval and outlining conditions to be met within specified time periods by the Organization
	or a decision made by Alberta on an AOP.
Approval Review	Committee comprised of senior Alberta staff that provides recommendations to the Executive
Committee	Director of Forest Management Branch regarding DFMPs.
Armillaria root rot	Armillaria spp.
A-spatial Proxy	A non-spatial representation of a forest management activity that has real elements of space
1	and time.
Assumptions	A judgmental decision made by a planner or decision maker that supplies missing values,
1	relationships, or societal preferences for some informational component necessary for making a
	decision
Atropellis canker	Atropellis piniphila
Audit	An official examination and verification of records, activities, accounts, actions, operations,
	etc., against stated standards of performance and compliance.
Bared soil	Any soil where the organic layers and vegetation have been removed.
Barriers to fire spread	Those biophysical landscape features that either do not burn, or at certain times of the fire
	season are "fire resistant." Some of the features that do not burn include water, rock, cultivated
	fields, improved roads, (with a grade). (Stegehuis)
Biological diversity	The variety, distribution and abundance of different plants, animals and microorganisms, the
(biodiversity)	ecological functions and processes they perform, and the genetic diversity they contain at local,
	regional or landscape levels of analysis. Biodiversity has five principal components: (1) genetic
	diversity (the genetic complement of all living things); (2) taxonomic diversity (the variety of
	organisms); (3) ecosystem diversity (the three-dimensional structures on the earth's surface,
	including the organisms themselves); (4) functions or ecological services (what organisms and
	ecosystems do for each other, their immediate surroundings and for the ecosphere as a whole,
	i.e. processes and connectedness through time and space); and (5) the abiotic matrix within
	which the above exists, with each being interdependent on the continued existence of the other.
	[Dunster]
Borrow pit	A small quarry or excavation, which provides material for use in the construction project.
	[Revised from Dunster]
Buck	To cut a felled or downed tree into shorter lengths.
Buffer	Used in several contexts. (1) In protecting critical nesting habitat areas, the buffer is an area of
	forest land that reduces the impacts of adjacent activities on the critical area. The dangers
	associated with adjacent disturbances might include wind-throw or wind damage to nest trees
	and young birds in the nest, increased predation and loss of interior forest conditions. (2) A
	strip of land between two areas under different management regimes. Pesticide buffer zones are
	used to limit the possible drift, run-off or leachate of pesticide from a site into other areas, such

	as waterbodies or creeks. Streamside buffers are used to limit the effects of logging on creeks, such as siltation, loss of shading, loss of nutrient inputs from trees and degradation of riparian zones. The size and composition of the buffer zone depends on its intended function. (3) An area maintained around a sample or experimental plot to ensure that the latter is not affected by any treatment applied to the area beyond the buffer. (4) In GIS work, a new polygon computed on distance from a point, line or existing polygon. (5) In managing biosphere reserves, an area or edge of a protected area. Examples of compatible activities might include tourism, forestry, agroforestry, etc. The objective of the buffer zone is to provide added protection for the core reserve area. [Dunster]
Clearcutting	A regeneration system where all or most of the merchantable trees in a defined area are harvested in one cutting with reproduction obtained through artificial or natural means.
Coarse filter management	Conservation of land areas and representative habitats with the assumption that the needs of all associated species, communities, environments and ecological processes will be met. [Dunster]
College	The College of Alberta Professional Foresters (CAPF) or the College of Alberta Professional Forest Technologists (CAPFT).
Commercial Thinning	A partial cut where trees of a merchantable size and value are removed to provide an interim harvest while maintaining a high rate of growth on the remaining, well-spaced, final crop trees. Used to capture volume likely to succumb to competition pressures and be lost to disease, insect, or dieback.
Commercial timber permit (CTP)	A timber disposition issued under Section 22 of the Forests Act authorizing the permittee to harvest public timber.
Compaction	A transfer of wheel pressure to soils causing collapse of large air-filled pores, a type of disturbance when tire imprint is often invisible under the duff layer. Soil susceptibility to compaction is maximal when soil is at field capacity, which can be detected by stability of hand cast. Most of soil compaction occurs during the first passes of equipment because soil gains strength with each additional pass.
Compartment	A subsection of an FMA for which operational plans are developed.
Conifer Predominant	Conifer predominant is when there is = or >50% conifer within the inventory label.
Connectivity	A measure of how well different areas (patches or a landscape are connected by linkages, such as habitat patches, single or multiple corridors, or "stepping stones" of like vegetation. The extent to which conditions among late successional/climax forest areas provide habitat for breeding, feeding, dispersal and movement of late successional - or climax-dependent wildlife or fish species. Natural landscapes often tend to be better connected than those that have been heavily influenced and disturbed by human activities. Consequently, there is a body of opinion that the best way to avoid fragmentation of landscapes is to maintain, or re-establish, a network of landscape linkages. At a landscape level, the connectivity of ecosystem functions and processes is of equal importance to the connectivity of habitats. [Dunster]
Constraints	The restriction, limiting, or regulation of an activity, quality or state of being to a predetermined or prescribed course of action or inaction. Constraints can be a result of policies or political will; management direction, attitudes and perceptions; or budget, time personnel and data availability limitations; or, more typically, a complex interaction of all these factors. [Dunster]
Corrective Actions	May include one or more of the following:  - Direct that the work be corrected and re-submitted;  - Carry-out an appropriate enforcement response;  - Refer the matter to the Complaints Director of the appropriate College to investigate the complaint.
Corridor	1 A physical linkage connecting two areas of habitat and differing from the habitat on either side. Corridors are used by organisms to move around without having to leave the preferred habitat. A linear habitat patch through which a species must travel to reach habitat more suitable for reproduction and other life sustaining needs. Many corridors, linking several patches of habitat, form a network of habitats. The functional effectiveness of corridors depends on the type of species, the type of movement, the strength of the edge effects and its shape. 2 An area of uniform width bordering both or one side of a lineal feature, such as a stream or route. [Dunster]

Cross-drainage structures	Culverts or other drainage structures that permit water to move from one side of a road to the other, normally under the road grade.
Culmination age	The age at which the stand, for the stated diameter limit and utilization standard, achieves its maximum average rate of volume production (the Mean Annual Increment, or MAI is maximized.
Deactivation	Taking a road out of active use through implementation of erosion control measures, road blocks and/or other methods.
Deciduous predominant	Deciduous predominant is when there is > 50% deciduous in the inventory label.
Deciduous timber	A quota of deciduous timber.
allocation (DTA)	
Deleterious material	Section 34(1) of the Fisheries Act defines "deleterious substance" as:  (a) Any substance that, if added to water, would degrade or alter or form part of a process of degradation or alteration of the quality of that water so that it is rendered or is likely to be rendered deleterious to fish or fish habitat or to the use by man of fish that frequent that water, or
	(b) Any water that contains a substance in such quantity or concentration, or that has been so treated, processed or changed, by heat or other means, from a natural state that it would, if added to any other water, degrade or alter or form part of a process of degradation or alteration of the quality of that water so that it is rendered or is likely to be rendered deleterious to fish or fish habitat or to the use by man of fish that frequent that water.
Desired Future Forest	A spatially explicit projected range of conditions of the forest landscape 100+ years into the future. The range of forest conditions defines the goal towards which forest management will be directed. It is our best guess today on the arrangement of forest age classes, roads and habitats that will provide for a set of objectives and desired outcomes that have been identified for the area.
Detailed forest	A long-term plan used to outline higher-level management objectives, sustainability and
management plan (DFMP)	timber production assumptions for a Forest Management Agreement (FMA).
Displaced soil	Mixed mineral, surface and sub-surface horizons that have been deposited off the road or disturbed surface to a depth of 15 cm or greater.
Disturbance patterns	The spatial and temporal arrangement of disturbances.
Ditch blocks	Barriers constructed across ditches to retard water flow, to redirect water from the ditch or to form a small catch basin.
Downed woody debris	Woody material >1cm in diameter, stumps and snags < 1.3 m tall and dead trees leaning >45 degrees. The woody material left on site after logging including both pre-existing and harvest-generated material (downed boles, limbs, tops and stumps). Includes highly decomposed and vegetated material as long as it is recognizable as woody.
Due Diligence	- Taking and documenting steps to ensure that the desired outcome is achieved or that the chances of a negative consequence or outcome is minimized.  - Ensuring completeness, correctness, consistency and repeatability.  - Demonstrating how conclusions were reached.
	<ul> <li>Using mechanisms, such as but not limited to checklists and standard operating procedures, to demonstrate that appropriate procedures were followed and to ensure that no relevant steps or considerations were missed.</li> <li>Keeping and maintaining appropriate files and filing systems as well as document retention policies and practices.</li> </ul>
Duff layer	The organic horizons of the soil profile (LFH). Commonly referred to as the forest floor.
Dwarf mistletoe	Arceuthobium americanum Nutt.
Ecological integrity	The quality of a natural, unmanaged or managed ecosystem in which the natural ecological processes are sustained, with genetic, species and ecosystem diversity assured for the future.  [Dunster]
Embedded operators	Includes quota holders, permittees and other industrial operators with dispositions located within a Forest Management Agreement Area.
Enhanced Forest	Enhanced forest management is defined as improvements in growth projections that result from
Management (EFM)	thinning, fertilizing, tree improvement or drainage.

Environmental field report (EFR)	A document that must be submitted for most green area disposition applications as required under the Public Lands Act. The disposition applicant completes the EFR, which includes
report (El It)	details on construction practices and environmental issues, and contains operating conditions
	that apply to the approved disposition. The EFR forms part of the approval for the Public Lands
	Act disposition.
Even-aged stands	A stand of trees in which the age differences among trees are small, usually less than 10 to 20
	years, or 30% of the rotation age in stands more than 100 years old. Even-aged stands result
	from disturbances occurring at one point in time, such as wildfires, a clearcut, a seed tree cut,
	or a shelterwood cut or coppicing. [Dunster]
Features	The features represented on a map that describe the physical aspects of the harvest design. E.g.
	harvest area boundaries, roads, buffers, and wildlife habitat.
Fire hazard evaluation	A conversion of forest inventory classifications to fire behaviour prediction fuel typing
	(AVI2FBP), crown fire threshold modeling (CROSUM) and determination of head fire
	intensity percentiles (spring, summer and fall).
Fire risk occurrence	Location of person-caused and lightning fires in relation to the fire hazard evaluation. It is used
	to represent "fire danger" in a spatial context.
FireSmart Community	A standard 10-kilometre radius around the community extending from the Wildland Urban
Zone	Interface Zone. A unique data set will be gathered for this zone for community protection
	planning to provide a fundamental linkage between FireSmart Communities and FireSmart
	Landscapes
FireSmart Landscape	This zone extends beyond the FireSmart Community Zone overlapping multiple jurisdictions at
Zone	a broad landscape level. This zone focuses on mitigating the likelihood of large, high intensity,
	high severity fires. Fire, Forest and Land Management planning are integrated and designed to
	reduce the negative ecological, economic and social impacts of wildfire while maximizing the
	positive attributes of wildfire.
FireSmart Landscapes	The philosophy that seeks to mitigate the likelihood of large, high intensity and high severity
-	fires. FireSmart landscapes are designed to recognize the interaction between ecological,
	economic and social impacts, hence maximize the positive ecological impacts and minimize
	the negative economic and social impacts.
Floodplains	Flat land bordering a stream or river onto which a flood will spread. The underlying materials
	are typically unconsolidated and derived from past stream transportation activity. The extent of
	the floodplain varies according to the volume of water, and its 50-year-old floodplain would be
	defined by the largest flood that would, on average, occur once within a 50-year-period,
	estimated from historic stream flow records. [Dunster]
Forest Area Manager	The senior Alberta manager located at a Forest Area charged with supervision of all forest
	management activities in a Forest Area. It may also mean someone else who is authorized to
	approve an AOP.
Forest Health	A condition of the forest; a forest is considered healthy if it can sustain itself to meet the
	specific forest land management objectives of today or in the future.
Forest Management	A contract between the province of Alberta and the FMA holder whereby the province provides
Agreement (FMA)	an area-based Crown timber supply. In return, the FMA holder commits to the following:
	Managing the timber resource on a perpetual sustained yield basis, taking into consideration a
	broad range of forest values in determining forest management practices.
	Meeting defined economic objectives, including capital investment and job creation, and
	seeking out new business opportunities that provide measurable economic benefits for both the
	province and the FMA holder.
	The FMA gives the FMA holder the right to access Crown fibre. In return, the FMA holder
	commits to forest management responsibilities, which may change from time to time.
Forest Management Plan	Generic term for Preliminary Forest Management Plans, Detailed Forest Management Plans,
	Forest Management Unit Plans, General Development Plans, Annual Operating Plans.
Forest Management Unit	An administrative unit of forest land designated by the Minister, as authorized under Section
(FMU)	14(1) of the Forests Act.
Forest officer	An employee of Alberta appointed in accordance with the Public Service Act who represents
	the Minister in the administration of the Forests Act, the Timber Management Regulation, the
	Public Lands Act, and the Forest and Prairie Protection Act and Regulations on public forested

	lands.
Forest operations	Includes all activities related to timber harvesting, including site assessments, planning, road
_	construction, harvesting, reclamation and reforestation.
Forest operator	The timber disposition holder or person responsible for controlling harvest planning and
1	operations in the timber disposition. It also refers to those persons working on behalf of the
	disposition holder while conducting forest operations.
Forest tent caterpillar	Malacosoma disstria
Forests Act, the	The legislative statute that authorizes the Minister to administer and manage the forested lands
	of Alberta.
Full Review	An evaluation of the acceptability for approval of a submitted document involving referrals to
	government departments, independent experts, or others as appropriate, and a risk analysis
	prior to Alberta granting approval to the submitting Organization.
Genetic Diversity	The genetic variability within a population or a species; the number and relative abundance of
	alleles. Genetic diversity can be assessed at three levels:
	Diversity within breeding populations,
	Diversity between breeding populations within any one geographic area,
	Diversity within the species
Grazing disposition	An authorization issued by Alberta for the purpose of domestic livestock grazing on public land
	(i.e., lease, license or permit).
Green-up period	The time needed to re-establish vegetation after a disturbance. Specific green-up periods may
	be established to satisfy visual objectives or hydrological requirements, or as a means of
	ensuring re-establishment of vegetation (for silviculture, wildlife habitat or hydrological
G 15 1	reasons) before adjacent stands can be harvested.
Ground Rules	Standards for operational planning and field practices that must be measurable and auditable
<u> </u>	and based forest management plan objectives.
Growing Stock	The sum (by number, basal area or volume) of trees in a forest or a specified part of it.
Guideline	A preferred or advisable course of action respecting land and resource management. Guidelines
	imply a degree of flexibility, based on administrative judgment or feasibility of applying the
TT .	guideline, and are consequently not normally enforceable through legal means.
Harvest area	A specified land area with defined boundaries where timber harvesting is scheduled, or has
II C	occurred. (commonly referred to as a cut block)
Harvest area form	A map and harvest area comments for each laid-out harvest area.
Hiding cover	See "sight distance."
High-water mark	Stream course water levels corresponding to the top of the unvegetated channel or lakeshore.
Historical resource	Any work of nature or man that is primarily of value for its palaeontological, archaeological, prehistoric, historic, cultural, natural, scientific or aesthetic interest, including, but not limited
Interpretive Bulletin	to, the structure or object and its surrounding site.
interpretive bulletin	Document issued from time to time by Alberta describing protocols, standards, methods or other applicable to forest management planning.
Harvest area aesthetics	Overall quality of operations in respect to the real or imagined effect on visual quality and/or
Tranvest area aestrictics	the environment within a particular harvest area.
Harvest Level	A volume or area of timber determined through timber supply analysis available for harvest on
Trai vest Lever	an annual sustainable basis within a DFA. A harvest level is not an AAC unless approved by
	the Minister.
Inoperable	Classification of a forest site based on the potential to harvest timber on that site, as affected by
торегавіс	physiographic characteristics, moisture regime and harvesting equipment/technology.
Insects and Diseases	Biological, physiological, and environmental agents that have an adverse effect on the health of
insects and Diseases	the forest. These agents include insects; nematodes; micro-organisms (viruses, bacteria, fungi);
	parasitic plants; mammals; birds; and non-infectious disorders caused by climate, soil, applied
	chemicals, air pollutants and other physiographic conditions.
Integrated resource	IRM is an interdisciplinary and comprehensive approach to decision making for the
management (IRM)	management of natural resources. IRM integrates decisions, legislation, policies, programs and
	activities across sectors to gain the best overall long-term benefits for society and to minimize
	conflicts. This approach recognizes that the use of a resource for one purpose can affect both
	the use of a resource for other purposes and the management and use of other resources. IRM is
	the use of a resource for other purposes and the management and use of other resources. IKM is

	based on:
	Co-operation, communication, co-ordination and the comprehensive consideration of all
	resource values. This philosophy is centered on the belief that efforts to manage natural
	resources will be more successful if they are co-ordinated at all levels within government; and
	Appropriate consultation before action. Those who are significantly affected by a decision should have the opportunity to participate in the decision making process.
Integrated resource plan	A regional plan developed by provincial government agencies in consultation with the public
	and local government bodies. It provides strategic policy direction for the use of public land
	and its resources within the prescribed planning area. It is used as a guide for resource planners,
	industry and publics with responsibilities or interests in the area.
Interests	The wants, needs, concerns and desires of each party that provide motivation to be concerned about an issue or topic.
Interior forest conditions	The environmental conditions typical of the central or interior part of a habitat patch. They are
interior rorest conditions	usually relatively stable and are not influenced by the changing climatic conditions and other
	variables (noise, wind, sunlight, temperature, moisture) associated with edge conditions.
	[Dunster]
Issue	The topic to be discussed. The problem to be solved. The theme of the discussion.
Jack pine budworm	Choristoneura pinus
Landing	Any area where logs are gathered for processing or further transport to a mill site.
Landscape	A landscape (or LMU) is a heterogeneous area in which the pattern of the mosaic of local
	ecosystems or land uses is repeated in similar form throughout kilometres wide area (after
	Forman 1986). Landscapes may coincide with a climatic, physiographic or ecological
	boundary. However, landscapes are not strictly ecologically based and include human use and
	modification of the area.
Landscape fire assessment	Information on the effects of fire which may be used to influence forest management strategies
•	and tactics over a landscape. The wildfire threat component of the landscape fire assessment
	handles the negative aspects of fire, and fire regime analysis handles the positive attributes.
	Both "wildfire threat" and "fire regime" need to be considered in order to provide a balanced
	"landscape fire assessment." [Stegehuis]
Large patch of residual	A 0.2 to 2 ha patch of undisturbed canopy forest surrounded by harvested area. At least half of
trees	the trees in the patch should be large residual trees.
Large residual tree	A residual tree with a diameter measured at breast height (DBH) greater than the approximate
8	average merchantable tree DBH of the harvest area.
Letter(s) of	An agreement(s) signed between the Organization and the Crown outlining commitments and
Understanding	timelines for each party on future timber production audits as referenced in the "Timber Audit
	Framework."
License of occupation	A disposition issued by Alberta authorizing occupation of a linear corridor, often for an access
(LOC)	road.
Logfill	Stream crossings constructed with logs placed in a streambed parallel to the flow of the water.
Logging slash	The unusable trees, shrubs or portions thereof that result after tree felling, skidding and
- 66 6	processing at the harvest site.
Machine-free zone	The area protected from machinery which would cause soil damage.
Mass-wasting	Movement of large masses of land, soil or regolith (i.e., slumping, landslides, rock slides and
	massive undercut erosion).
Mature stands	Stands that have reached rotation age or have a decreasing growth rate.
Mean Annual Increment	The average annual increase in volume of individual trees or stands up to the specified point in
	time. The MAI changes with different growth phases in a tree's life, being highest in the middle
	years and then slowly decreasing with age. The point at which the MAI peaks is commonly
	used to identify the biological maturity of the stand and its readiness for harvesting.
Maximum Mean Annual	The volume available at the culmination of mean annual increment. The volume/ha described
Increment	by the point on a volume/ha: age graph where the curve of mean annual increment crosses the
moromont	curve of the current annual increment (CAI).
Mixedwood forest	A forest type in which the softwood component is between 20% and 80% by crown closure.
Model	An idealized representation of reality developed to describe, analyse or understand the
	behaviour of some aspect of this reality. A mathematical representation of relationships under

	study. The quest to find a subset of variables and a function between them that predicts one or
Manufactural and a	more dependent variables.
Mountain pine beetle	Dendroctonus ponderosae
Noxious Weed	A plant designated under the Weed Regulation (AR 171/2001) of the Weed Control Act.
Organization	The proponent charged with developing the FMP. This may be a corporation, cooperative, or a public agency.
Partial cutting	A treatment where significantly less than 100% of the trees are harvested from a stand or area.
	It includes commercial thinning, even when the intention is leading to a final clearcut.
Pattern	The arrangement of forest stands or harvest units.
Permanent reserve	An area permanently excluded from harvesting in the DFMP.
Permanent roads	Roads that will be in use for more than five years.
Permanent sample plots	A fixed or variable area plot established for (forest) sampling and measurement purposes, and
(PSP)	designed for remeasurement.
Phase III forest inventory	A provincial forest inventory of the forested lands of Alberta.
Planning Horizon	The length of time over which a series of defined management actions occur. For the purposes
	of modeling, usually equivalent to two full rotations.
Precautionary AAC	A level of harvest set that minimizes the risk of negatively impacting forest resources from an
	inadequately justified management assumption or in the absence of a comprehensive DFMP for the DFA.
Pre-commercial Thinning	A silvicultural treatment to reduce tree density in young stands, carried out before the stems
	reach merchantable size. The intent is to concentrate the site's growth potential on fewer trees
	thereby accelerating stand development and reducing the time to final harvest, retaining more
	live crown, creating opportunities for future commercial thinning activities and improving
	stand operability.
Preliminary Forest	A plan submitted by FMA holders within 12 months of signing a new agreement (includes a
Management Plan	major revision to an existing agreement). It establishes an interim harvest level and cut
	sequence complete with justifications. This plan is the basis for harvest authorization until
	replaced by the Detailed Forest Management Plan.
Prescribed burn	The planned use of carefully controlled fire to accomplish predetermined management goals
	(e.g., site preparation for planting, reduction of fire hazards or pest problems, improvement of
	the ease with which the site can be traversed, and creation of better quality browse for wildlife).
	[Dunster]
Prohibited debris	Any flammable debris or waste material that, when burned, may result in the release of dense
	smoke, offensive odours or toxic air contaminants. It includes:
	(a) Garbage or refuse from commercial or industrial operations
	(b) Rubber or plastic, or anything containing or coated with rubber or plastic or similar
	substances
	(c) Used oil from internal combustion engines, hydraulic oil and lubricants (d) Motor vehicle
	tires.
Quadratic Diameter	The diameter of the tree with average basal area for a given stand.
Quota	The timber quota is a share of the allowable cut of coniferous timber within a forest
	management unit.
Reclamation of roads	Permanent removal of watercourse crossings; re-contouring of road crown and ditches;
	reseeding or planting of the former right-of-way.
Recreationalist	A person who participates in outdoor activities in the forest, such as horseback riding, ATV
	riding, snowmobiling, hiking, cross-country skiing, wilderness area experience, hunting,
	fishing, berry-picking, wildlife viewing, photography, camping, canoeing, etc.
Recreation Site	Includes areas designated by Alberta as Ecological Reserves, Wilderness Areas, Wildland
	Parks, Provincial Parks, Heritage Rangelands, Natural Areas, and Recreation areas.
Regeneration	The renewal of a tree crop by natural or artificial means. It may also refer to the young crop
-	itself.
Regulated Forestry	A Registered Professional Forester (RPF) on the Registered Professional Forester Register of
Professional	the College of Alberta Professional Foresters (CAPF) or a Registered Professional Forest
	Technologist (RFPT) on the Registered Professional Forest Technologist Register of the
	College of Alberta Professional Forest Technologists (CAPFT).

Reserve	In its strictest sense, an area of land designated as being off-limits to any exploitive activities that might change the nature of the area. Not all reserves are so tightly controlled. [Dunster]
Residual structure	Standing structure that is taller than 2 m, within a harvested area. Areas buffered for sensitive ecological or wildlife habitat may be included for residuals. Required buffers for lakes and small and large permanent streams are not included. This includes non-merchantable trees and shrubs, live merchantable trees, snags and stubs.
Residual tree	A live canopy tree that is spatially within a harvested area. Areas buffered for sensitive ecological or wildlife habitat may be included for residuals. Required buffers for lakes, small and large permanent streams are not included.
Resources	Physical and intrinsic features of the land, including but not limited to timber, wildlife, water and soil.
Restricted Weed	A plant designated under the Weed Regulation (AR 171/2001) of the Weed Control Act.
Review	Acceptance or appraisal conducted by Alberta
Review Team	A group of senior Alberta officials and the Forest Management Planning Forester formed to review detailed forest management plans.
Right-of-way (ROW)	A cleared area, usually linear, containing a road and its associated features such as shoulders, ditches, cut and fill slopes, or the area cleared for the passage of utility corridors containing power lines or over- or under-ground pipelines. Typically, the right-of-way is a specially designated area of land having very specific rights of usage attached. Someone else may own rights-of-way. [Dunster]
Riparian area or management zone	(1) The band of land that has a significant influence on a stream ecosystem or is significantly affected by the stream. It often has specialized plant and animal communities associated with it. [Anon]  (2) Terrestrial areas where the vegetation complex and microclimate conditions are products of
	the combined presence and influence of perennial and/or intermittent water, associated high water tables and soils that exhibit some wetness characteristics. Normally used to refer to the zone within which plants grow rooted in the water table of these rivers, streams, lakes, ponds, reservoirs, springs, marshes, seeps, bogs and wet meadows. The riparian zone is influenced by, and exerts an influence on, the associated aquatic ecosystem. [Dunster]
Root collar weevils	Hylobius spp.
Rotation	The period of years required to establish and grow even-aged timber crops to a specified condition of maturity.
Ruts	Machine depressions in the soil which are determined by depth and length: where the depth of the organic dark humus material is greater than 30 cm, a rut is a depression that shears the organic layer of soil (a sheared organic will expose a vertical face greater than 20 cm of the organic layer).  Where the depth of the organic material is less than 30 cm, a rut is a depression exceeding 10 cm into the mineral soil.  Length: An impacted area meeting the rut depth criteria that is greater than 4 m long.  A continuous track with a rut less than 4 m because of stumps, logs or rocks lifting the vehicle will still count as a rut if the total length of the smaller holes is greater than 4 m.
Rutting/ puddling	A paste-like behaviour of wet soil when most of the soil pores are filled with water and soil literally flows from underneath the wheel to the sides and upward forming visible tire imprint into the mineral soil. Intensity/depth of rutting is directly related to the number of equipment passes. Soil is considered susceptible to rutting when it forms a stable hand cast.
Selection Harvesting	A silvicultural system used to create or maintain uneven aged stands. Usually accomplished through the periodic removal of groups of trees or individual trees, while full residual stand growth rates are maintained and natural regeneration from overstory trees is encouraged. Not to be confused with selective harvesting, or high-grading, where trees are selected and removed periodically based solely on economic criteria. Selective harvest is not designed to improve the growing conditions of the remaining crop trees as Selection harvest is.
Sensitive or Complex sites	Sites that have soil, water, slope, aesthetic, vegetation or wildlife characteristics that require special protection beyond the normal precautions described in the ground rules. They may be
G 1/1 17 17	complex if many values or issues are involved.
Sensitive soil site	Any site that may be prone to soil movement, soil erosion, mass wasting or siltation due to

	steep slopes, wet ground, seepage areas, springs, fine textured soils or soils prone to mass wasting.
Sensitivity Analysis	An analytical procedure in which the value of one or more parameters is varied; the changes that this produces are analysed in a series of iterative evaluations. If a small change in a parameter results in a proportionately larger change in the results, the results are said to be sensitive to the parameter.
Seral stages	A stage in succession. A series of plant community conditions that develop during ecological succession from a major disturbance to the climax stage. Most common characteristics/classifications include tree species and age.
Sight distance	The distance at which 90% or more of an adult big game animal is hidden from the view of a human. This distance may vary from one stand to another.
Silt fence	Permeable fabric barriers installed along the contour to filter surface water runoff and trap sediment from sheet or overland flow and prevent it from entering streams.
Silvicultural systems	Systems that follow accepted silvicultural principles, whereby the tree crops are tended, harvested and replaced to produce a crop of a desired form. This includes even-aged (i.e., clearcutting, shelterwood or seed tree cutting) or uneven-aged (i.e., selection cutting) systems. A planned program of silviculture treatments over the life of a stand, it includes the harvesting and the follow-up tending to the next rotation. [Smith, 1996]
Silvicultural Transitions	Stand type or cover type changes resulting from planned silvicultural practices on the DFA in natural and managed stands (i.e. natural to managed, managed to managed). Changes relate to species and species mixes, densities and growth trajectories from basic or enhanced management.
Silviculture	The theory and practice of controlling the establishment, composition, health, structure and growth of forests in order to achieve specified management objectives.
Site preparation	Any action taken in conjunction with a reforestation effort (natural or artificial) to create an environment favourable for survival of suitable trees during the first growing season. Altering the ground cover, soil or microsite conditions can create this environment; using biological, mechanical or manual clearing; prescribed burns; herbicides or a combination of methods.  [Dunster]
Skid trail	An unimproved temporary forest trail suitable for use by equipment such as bulldozers and skidders in bringing trees or logs to a landing or road.
Slenderness Coefficient	The ratio of height to diameter at breast height. Used to estimate windthrow and breakage potential of a stand.
Small patch of residual trees	A patch of less than 0.2 ha of undisturbed canopy forest surrounded by harvested area. The patch must be composed of at least four canopy trees. At least two of the trees in the patch should be large residual trees.
Snag	A dead tree that is taller than 2 m.
Soil Displacement	A loss of nutrient-rich organic layers, and top mineral soil as a result of harvesting activities. Bare mineral soil is susceptible to raindrop impact causing soil crusting, increased surface runoff, and erosion.
Soil disturbance	In the context of the 5% maximum allowable area within a harvest area, includes bared landing areas, temporary roads, displaced soils or ruts.
Soil productivity	The capacity of a soil to provide for growth.
Spacing Factor	Inter-tree distance expressed as a percentage of the stand's top height.
Spatial	Of, or existing in, space. [Webster's]
Species at risk	Any species known to be "at risk" after formal detailed status assessment and designation as "Endangered" or "Threatened" in Alberta. The list of species is maintained by Alberta.
Species of management concern	Species within the forest management planning area that have an identified value (social, economic, ecological) and are managed to ensure their continued protection and/or use. This includes species that are hunted or trapped, as well as those that are endangered or threatened.
Spruce beetle	Dendroctonus rufipennis
Stakeholder	Anybody who feels that his/her interests will be affected by the outcome of a decision making process.
Stand	A community of trees sufficiently uniform in species, age, arrangement or condition as to be distinguishable as a group in the forest or other growth in the area. A stand may also be that

	polygon as defined in the AVI or Phase III inventory.
Stand Density	A stand model based on data from the $-3/2$ power law for self-thinning. Illustrates the
Management Diagram	relationships between diameter and height with stand density over time.
(SDMD)	relationships between diameter and neight with stand density over time.
Strippings	Layers of humus-bearing topsoil and fine woody material above mineral soil that have been
	stripped off during road or landing construction.
Stub	A large residual tree that has been "topped off" at approximately 6 m to create an artificial
	snag.
Subgrade	The road base.
Subsequent pass	Any harvest occurring after the first harvest pass.
Suppression capability	The effectiveness of traditional fire suppression tactics. It is an objective evaluation of initial
	attack response time, access for ground support resources, water availability and terrain which
	might adversely impact movement of resources.
Sustainable forest	Management to maintain and enhance the long-term health of forest ecosystems, while
management (SMF)	providing ecological, economic, social and cultural opportunities for the benefit of present and
	future generations.
Temporal	Of, or limited by, time. [Webster's]
Temporary field authority	An authority issued under Section 19 of the Public Lands Act by an Alberta officer to grant
(TFA)	short-term land use activities on public land in the White or Green Areas. The TFA may or may
	not be related to an existing disposition that has also been issued under the Public Lands Act.
	The concept is to provide field-level service to an applicant, with access to public land for a
	specific purpose/use/activity, for a term of less than or equal to one year.
Temporary road	Roads that are part of a harvest area or that connect harvest areas, and are built, used and
	reclaimed before expiry of the Annual Operating Plan (AOP) or reclaimed within five years of
	construction.
Thermal cover	Generally, an area of at least 10 ha having a coniferous canopy at least 10 m in height, with at
	least 70% crown closure and a minimum width of 200 m. This cover is used by animals to
	assist in their temperature regulation during extreme weather conditions.
Three-pass harvest	A harvest pattern in which all the available merchantable timber in an area is harvested in three
7D: 1 1: '.'	separate passes. Normally it is done over approximately equal areas and in equal volumes.
Timber disposition	Licenses and permits that allow forest operators to harvest from Crown lands.
Timber Management	The legislative statute that describes the mechanism and regulations by which the forested
Regulation	lands of Alberta are managed. The Regulation is associated with the Forests Act.
Timber Operations	Includes all activities related to timber harvesting including site assessments, planning, road
Timber and the second	construction, harvesting, reclamation and reforestation.
Timber supply analysis	Calculations/computer models with built-in assumptions regarding forest growth patterns, used
(TSA)	to determine the annual allowable cut (AAC).
Timing constraints	A restriction or limitation on when an activity may be carried out.
Tolerance Limits	Acceptable degree of change that can be allowed before corrective action is taken.
Trapper	Holder of a trapping license.
Two-pass harvest	A harvest pattern in which all the merchantable timber in an area is harvested in two harvest
TT 1	passes. Normally, the harvest is done over approximately equal areas and in equal volumes.
Understory	The trees and other woody species growing under the canopies of larger adjacent trees and
TT	other woody growth. [Dunster]
Uneven-aged stand	Stands in which the trees differ markedly in age, usually with a span greater than 20 years.
Unstable slope	Slopes of loose or poorly consolidated materials beyond the angle of repose, geological
Litilization	features having a high probability of failure, or soils that will not support loads.
Utilization	The portion of the stand or individual tree used for manufacture of wood products, defined in
	terms of piece length and diameter at each end. Minimum standards for utilization are defined in the timber disposition
Validated words	in the timber disposition.
Validation	Work that has been prepared by, or reviewed and approved by an RFP. These professionals are
(Validation)	subject to an enforceable code of ethics and standards of practice and are expected to complete
	their work with due diligence to ensure such work is accurate. The RFPs who validate the
	work may have done the work themselves, contracted the work to be done, or supervised those
	who did the work, but in any case, the validating RFPs are accountable for the work being

	prepared with due diligence and being accurate. If more than one RFP is involved in preparing			
***	the work, the RFP that is most directly involved in the work is to validate the work.			
Values at risk	A listing of values which may be at risk of being reduced by wildfire. In order to complete a			
	spatial "priority" evaluation, information regarding values is required.			
Variance	Any change from a planned activity or result as compared to the actual activity or result.			
	Variance refers to the actual total change not net change. (i.e., cumulative not compensatory,			
	Two individual variances of $(+5)$ and $(-5) = a$ total variance of 10, not zero)			
Viable understory	Trees of desirable merchantable species that are windfirm and of sufficient vigour that they will			
	continue to grow after harvest.			
Viewshed	The visible area, as it appears from one or more viewpoints.			
Visual impact analysis	Estimates visual impact potential, determines acceptable design and layout, and guides			
(VIA)	measures to be taken during and upon completion of operations to reduce visual contrast.			
Visual quality objectives Broad objectives for visual resource management that set limits considered accepta				
(VQO)	average viewer, as to the form and scale of visible alteration.			
Visual resource	A relatively intensive reconnaissance of a landscape or parts of a landscape. A forest			
assessment (VRA)	management planning framework for assessing Alberta's visual resource base in a consistent			
	and systematic manner. Consists of four planning phases: visual resource inventory, visual			
	quality objectives, visual impact analysis and total resource design.			
Visual resource inventory	A quick and simple process of recording the expanses of viewable area, noting key features,			
(VRI)	their prominence and sensitivity in order to better direct proposed harvesting operations in			
	scenic or visually important areas.			
Visual Resource	A standardized process of identifying and assessing visual values to ensure that proposed			
Management	industrial developments in visually sensitive areas of Alberta, are planned and developed in a			
8	consistent manner. The process used is called a Visual Resource Assessment.			
Water availability	Availability of water which can be utilized for fire suppression.			
Water regime	Timing of water flow.			
Water source area	That portion of a watershed where soils are water-saturated and/or surface flow occurs and			
water source area	contributes directly to streamflow. The area of saturated interflow associated with a stream.			
Watercourse	The bed, bank or shore of a river, stream, creek or lake or other natural body of water, whether			
watercourse	it contains or conveys water continuously or intermittently.			
Watershed	An area of land, which may or may not be under forest cover, that drains water, organic matter,			
,, 4,015,1100	dissolved nutrients and sediments into a lake or stream. The topographic boundary, usually a			
	height of land, that marks the dividing line from which surface streams flow in two different			
	directions. [Dunster]			
Western gall rust	Endocronartium harknesii			
Wildland Urban Interface	The area where various structures and other human developments meet or are intermingled			
Zone	with the forest and other vegetative fuel types.			
Wildlife	Any species of amphibian, bird, fish, mammal and reptile found in the wild, living unrestrained			
Whame	or free roaming and not domesticated. Some definitions include plants, fungi, algae and			
	bacteria. [Dunster]			
Wildlife corridor	A strip of forest with a minimum width of 100m that connects two forested areas.			
Wildlife zone	As defined on Fish and Wildlife Referral Maps.			
Windfirm boundaries	Harvest area boundaries established at locations that are stable and that minimize the potential for timber losses from wind.			
Viold Curvo				
Yield Curve	Graphical representation of a yield table.			
Yield Table	A summary table showing, for stands (usually even aged) of one or more species on different			
7	sites, characteristics at different ages of the stand.			
Zone of Imminent	The density at which mortality occurs due to intra-specific competition.			
Competition Mortality				
(ZICM)				

## **List of Initialisms**

AAC	Annual Allowable Cut
AOP	Annual Operating Plan
ARC	Approval Review Committee
BOR	Basic Operating Rules
CAPF	College of Alberta Professional Foresters
CAPFT	College of Alberta Professional Forest Technologists
CCFM	Canadian Council of Forest Ministers
CT	Commercial Thinning
COP	Codes of Practice (Watercourse Crossings Codes of Practice, Water Act).
CSA	Canadian Standards Association
C&I	Criteria and Indicators
DHAP	Detailed Harvest Area Plan
DFMP	Detailed Forest Management Plan
EFM	Enhanced Forest Management
FLUZ	Forest Land Use Zone
FMA	Forest Management Agreement
FMP	See definitions - Forest Management Plans (generic)
FMU	Forest Management Unit
G&Y	Growth and Yield
GDP	General Development Plan
IRM	Integrated Resource Management
IRP	Integrated Resource Management Plan
$MAI_{Max}$	Maximum Mean Annual Increment
PCT	Pre-commercial Thinning
PDT	Plan Development Team
PFMP	Preliminary Forest Management Plan
PPG	Public Participation Group
RFP	Regulated Forestry Professional
RPF	Registered Professional Forester
RPFT	Registered Professional Forest Technologist
SFM	Sustainable Forest Management
SYU	Sustained Yield Unit
ToR	Terms of Reference
TMR	Timber Management Regulation made under the Forests Act
VOIT	Values, Objectives, Indicators and Targets

# $\underline{Appendix\ 5-FHP/AOP\ Checklists}$

# **Annual Operating Plan (AOP) Checklist**

Area		Disposition Number			
Company		QAAC			
Season of Harvest		Quadrant Production to date			
CTQ/DTA Number  Data Disposition Issued		Quadrant Volume remaining Proposed Production (this year)			
Date Disposition Issued Date Disposition Expires			Submission Date		<u></u>
Di					
	APPROVAL ITEM	YES/NO	INITIAL/DATE		
	Validated by RFP				
	Plan signed by imbedded tenure holders				
	AOP has an approved FHP(s)			Company	SRD
		_		(Y,N,N/A)	(Y,N,N/A)
A	dministration				
•	Digital copies of AOP to:				
	- Area Planning Forester				
	- Forest Officer				
	- other				
	Conditions from FHP have been add	dressed			
			lisposal, hauling, clean-up, reclamation,		
	Delegation of signing authority incl	uded where require	d		
•	Company is requesting dues relief, e	explanation and jus	tification provided.		
•	<ul> <li>Opening update verification submitted - all blocks logged in the previous year cross referenced against the ARIS report</li> </ul>			N/A	
$\mathbf{O}$	perating Schedule (as per sec	tion 3 5 4 c)			
O.	• •	•	est including area & volume by species		
-	with totals List of roads proposed for construct	ion, maintenance &	reclamation for non-LOC roads		
•	including watercourse crossings to b				
	Declaration of outstanding operation of outstanding operational items	nal items, or an agr	eement with Alberta on reporting		
	Debris disposal				
Δı	pplicable Final harvest Plans	(as ner section	3.4)		
	SHS was followed or variances iden	` •	<i>'</i>		
	All affected operators have agreed t	-			
	1	o the design as per	section 5.4.4	-	
-	Maps accurate as per section 3.4.5			<del></del>	
	- approved	•			
	11	SHS & variances			
			& harvest area boundaries		
		ispositions & reser			
		rses, their classific			
			page areas rs & classes for existing & proposed		
	,	rse crossing location	ons & types		
	- current in		iously harvested areas, existing		
	- sensitive	wildlife sites			
	Additional information as per section				
	Comments for each harvest area as per section 3.4.8				
	<ul> <li>Detailed harvest area plans as required per sections 3.4.10</li> </ul>				
Co	ompartment Assessments (as p				

•				
Is approved and includes any maps, analyses, & reports deemed necessary to address the issues				
<b>Reforestation Program (as per section 8.2)</b>				
Silviculture prescription is acceptable as per the Silv	iculture table			
Proposed silviculture treatment schedule				
Summaries of stratum declarations, stratum changes,				
• Proposed blocks are listed for declaration in lieu of s	survey & re-treatment			
Seed amounts are sufficient as per AFGRMS manual section 11.2				
Fire Control Plan (as per section 7.3)				
• Fire Control plan is complete				
Road Plan (as per section 11.2)				
All roads regardless of class, with a lifespan of > 5 y authority of a LOC	ears have been built under the			
All watercourse crossings are documented in the mo-	nitoring program as per section			
11.4.26 Constal Development Plan (agree goetien 2	2)			
General Development Plan (as per section 3.	.3)			
<ul> <li>Summary of variance as per section 4.1</li> <li>Describes volume supply by area, road standards/ co</li> </ul>	nstruction schedule & reclamation			
Agreement by other affected forest operators prior to				
Includes GDP schedule & map as per section 3.3.5				
Includes an as-built block map from previous year's	harvest			
Amendments to any AOP components are submitted	and justified (reforestation program,			
road plan, etc)				
<ul> <li>Incidental volume is to be used as per GDP</li> </ul>				
Consultation has been done for the GDP as per the First Nations Consultation Guidelines				
Q Q Q				
Company Sign Off				
Submitting RFP Validation	Company	Date		
Submitting RFP Validation (for integrated plans)	Company (Integrated operator)	Date		
(for integrated plans)	(integrated operator)			
SRD Sign Off				
Reviewing RFP Validation		Date		

 ${\bf Note:}\ \ {\bf This}\ {\bf Checklist}\ {\bf should}\ {\bf reflect}\ {\bf regional}\ {\bf or}\ {\bf FMA}\ {\bf Operating}\ {\bf Ground}\ {\bf Rules}\ {\bf -this}\ {\bf is}\ {\bf a}\ {\bf template}$ 

Note: The AOP shall be appraised by Alberta in accordance to the AOP checklist, with approval subject to the outcome of the appraisal.

## Disposition Number Area Company Date Disposition Issued Season of Harvest Date Disposition Expires CTQ/DTA Number Submission Date APPROVAL ITEM YES/NO INITIAL/DATE Validated by RFP Variance <20% compartment/decade Sum of proposed area to harvest and previously harvested area does not exceed 100% of SHS Compartment Assessment Required Adheres to all Ground Rules Plan signed by imbedded tenure holders SRD **Company** (Y,N,N/A)(Y,N,N/A)**Administrative Considerations** Copies of FHP to: - Area Planning Forester - Forest Officer - Fish & Wildlife - other FHP consistent with approved higher order plans (DFMP, SHS, GDP) Required disposition has been issued and is active FHP complete and legible - maps - block tables - reforestation program - detailed block plans where requested - contingency plans Copies required as per FMA or regional OGR Utilization Variance reported and summarized for FHP Utilization standard matches tenure document Deviations from utilization standards are identified, explained and justified (rub posts, high stumps, retention, etc) Ground Rule Deviations - If Answered "NO" Above All blocks containing ground rule deviations have been identified Explanation and justification provided for all ground rule deviations **Integration with Other Users** If the plan is not integrated, explanation and justification are provided Recipient of incidental volumes and chargeability is identified Trappers have been identified and contacted Trapper cabins, trails and other improvements are identified and integrated into the plan Recreational groups have been identified and contacted where issues have been observed. GTA completed and grazing disposition holders have been contacted (Directive 2006-1) Historical sites have been identified and integrated into plan Any issues raised by other users or the public have been documented Potential land use conflicts have been documented and mitigated (PNT, CNT, road use agreements, etc,)

**Final Harvest Plan Checklist** 

Access IVI	anagement	
	Access management, including control measures have been described and identified (location, timing, signage, etc)	 
Sensitive	Sites	
	Aesthetic/recreation concerns addressed	
	Water source areas identified and potential impacts mitigated	
•	Permafrost/peat land areas impacted by operations are identified, explained and justified (detailed block plans submitted)	 
Road Des	ign	
	Location, design and width of corridors have been identified	
	List of watercourse crossings including crossing type, watercourse classification, map identifier, etc	
•	Crossings not exempt under the Water Act are identified	
•	Any proposed permanent access in Caribou zones, Grizzly bear zones, or ungulate winter range has been identified, explained and justified	
	Existing access and LOCs integrated into the plan are identified	 
	Road reclamation and abandonment plan included	
•	Removal and reclamation of old crossings is identified	
Wildlife		
White		
·	Wildlife zones within the planning area are identified an addressed	
·	Harvest areas with timing restrictions identified. Block sequence may	 
	Harvest areas with timing restrictions identified. Block sequence may be required.  All known sensitive wildlife sites have been addressed (mineral licks, raptor nests, den sites, etc)	
	Harvest areas with timing restrictions identified. Block sequence may be required.  All known sensitive wildlife sites have been addressed (mineral licks, raptor nests, den sites, etc)  sease & Fire	
	Harvest areas with timing restrictions identified. Block sequence may be required.  All known sensitive wildlife sites have been addressed (mineral licks, raptor nests, den sites, etc)	
	Harvest areas with timing restrictions identified. Block sequence may be required.  All known sensitive wildlife sites have been addressed (mineral licks, raptor nests, den sites, etc)  sease & Fire  The FHP has complied with direction provided in Community	
	Harvest areas with timing restrictions identified. Block sequence may be required.  All known sensitive wildlife sites have been addressed (mineral licks, raptor nests, den sites, etc)  sease & Fire  The FHP has complied with direction provided in Community Firesmart Plans.	
	Harvest areas with timing restrictions identified. Block sequence may be required.  All known sensitive wildlife sites have been addressed (mineral licks, raptor nests, den sites, etc)  sease & Fire  The FHP has complied with direction provided in Community Firesmart Plans.  Known insect and disease infestations are identified and described	
Insect, Di	Harvest areas with timing restrictions identified. Block sequence may be required.  All known sensitive wildlife sites have been addressed (mineral licks, raptor nests, den sites, etc)  sease & Fire  The FHP has complied with direction provided in Community Firesmart Plans.  Known insect and disease infestations are identified and described  Mitigation of infestation, diseases or endangered timber described  Debris disposal methods identified	
	Harvest areas with timing restrictions identified. Block sequence may be required.  All known sensitive wildlife sites have been addressed (mineral licks, raptor nests, den sites, etc)  sease & Fire  The FHP has complied with direction provided in Community Firesmart Plans.  Known insect and disease infestations are identified and described  Mitigation of infestation, diseases or endangered timber described  Debris disposal methods identified  re  Watercourse crossings maintained for silviculture purposes are	
Insect, Di	Harvest areas with timing restrictions identified. Block sequence may be required.  All known sensitive wildlife sites have been addressed (mineral licks, raptor nests, den sites, etc)  sease & Fire  The FHP has complied with direction provided in Community Firesmart Plans.  Known insect and disease infestations are identified and described  Mitigation of infestation, diseases or endangered timber described  Debris disposal methods identified	

- -FHP's are approved through acceptance and will be considered approved on the date Alberta acknowledges receipt of the work.
- -Alberta shall notify the organization by acknowledging receipt within 5 working days of submission.
- -The notification date will be documented by Alberta as the start date for FHP approval.
- -Alberta shall periodically check the work and supporting documentation to verify its accuracy.
- -At any time, approval can be revoked where Alberta learns the FHP is inaccurate or deficient in content.

Company Sign Off		
Submitting RFP Validation	Company	Date
Submitting RFP Validation  (for integrated plans)	Company (Integrated operator)	Date
SRD Sign Off		
Reviewing RFP Validation		Date

Note: This Checklist should reflect regional or FMA Operating Ground Rules - this is a template.

Note: Appraisal of the FHP is required if "No" has been indicated on any of the above Approval Items.